



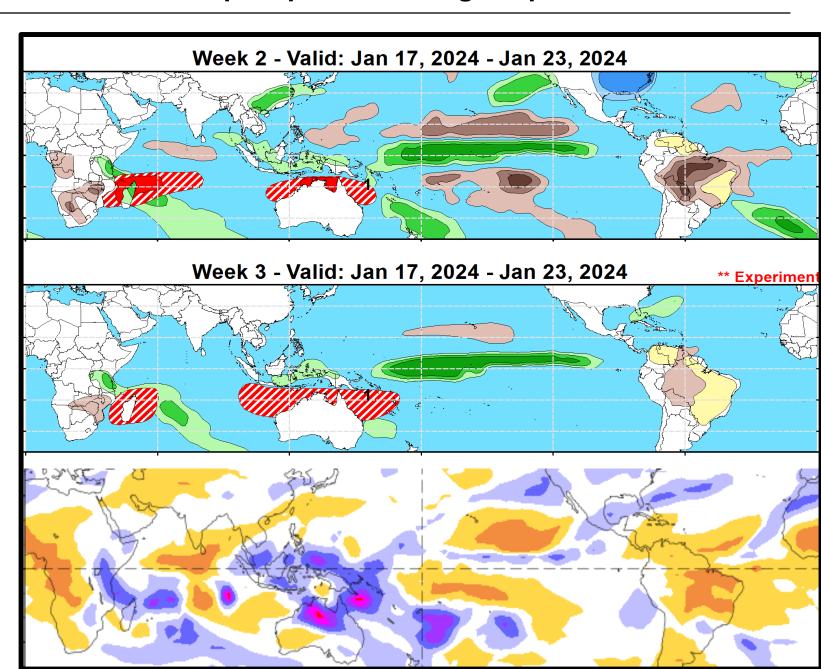
Weeks 2-3 Global Tropics Hazards Outlook 1/23/2024

Danny Barandiaran

NWS / NCEP / Climate Prediction Center

Outlook Review: TC development & anomalous precipitation during the past week

• 1: TC 07P



Synopsis of Climate Modes:

ENSO: (Jan 11, 2024 Update) next update on Thursday, Feb 8th

- ENSO Alert System Status: El Niño Advisory
- El Niño is expected to continue for the next several seasons, with ENSO-neutral favored during April-June, 20224 (73% chance).

MJO and other subseasonal tropical variability:

- •The MJO became more coherent as it propagated eastward over the Maritime Continent and into the Western Pacific. Good agreement exists in the dynamical models looking ahead, which initially favor a high amplitude MJO signal over the Western Pacific that weakens and slows after the week-1 period.
- •Enhanced convection associated with MJO activity is expected to provide favorable conditions for Tropical Cyclone (TC) development over the South Pacific Ocean.
- •The extratropical response with wintertime West Pacific MJO events can to the development of warmer than normal temperatures over the central and eastern U.S. Strong subtropical westerly flow is forecast both near the surface and aloft, potentially leading to an atmospheric river event to affect the West Coast of the U.S. during the week-2 period.

GTH Outlook:

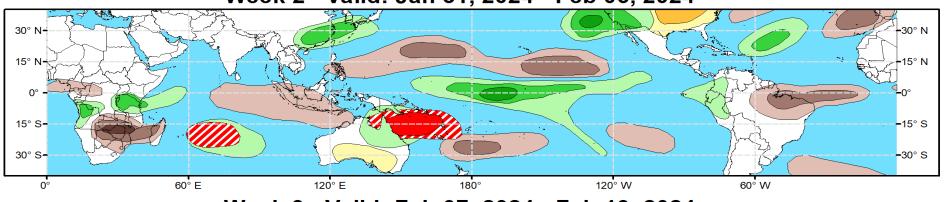


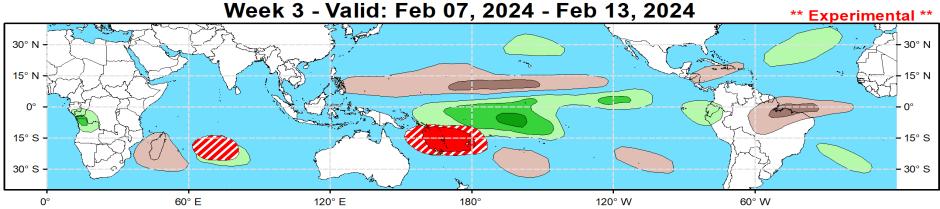
Global Tropics Hazards Outlook

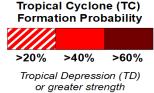
Climate Prediction Center

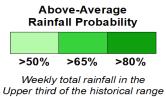


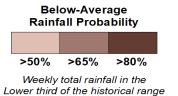
Week 2 - Valid: Jan 31, 2024 - Feb 06, 2024

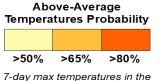


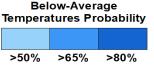










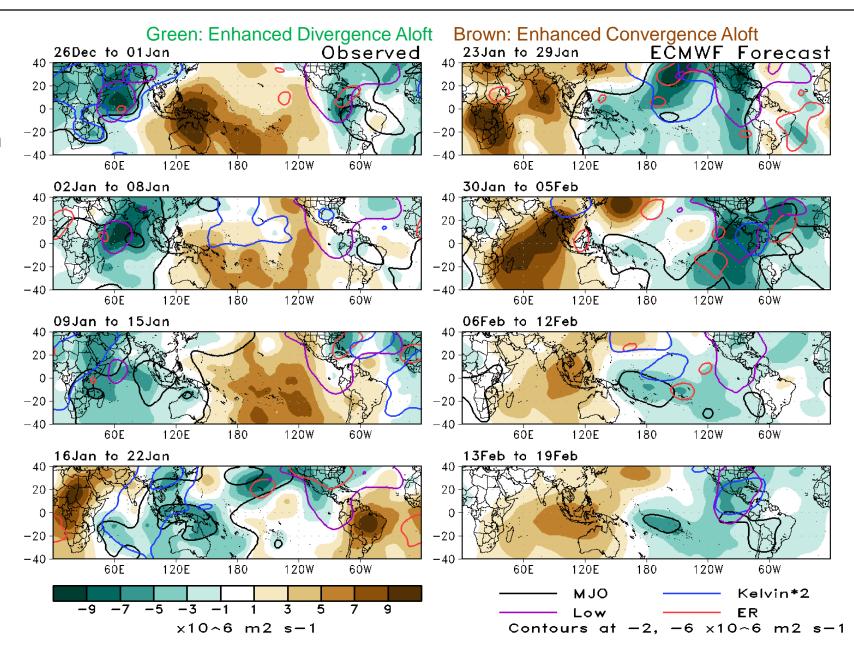


7-day max temperatures in the
Upper third of the historical range
Lower third of the historical range

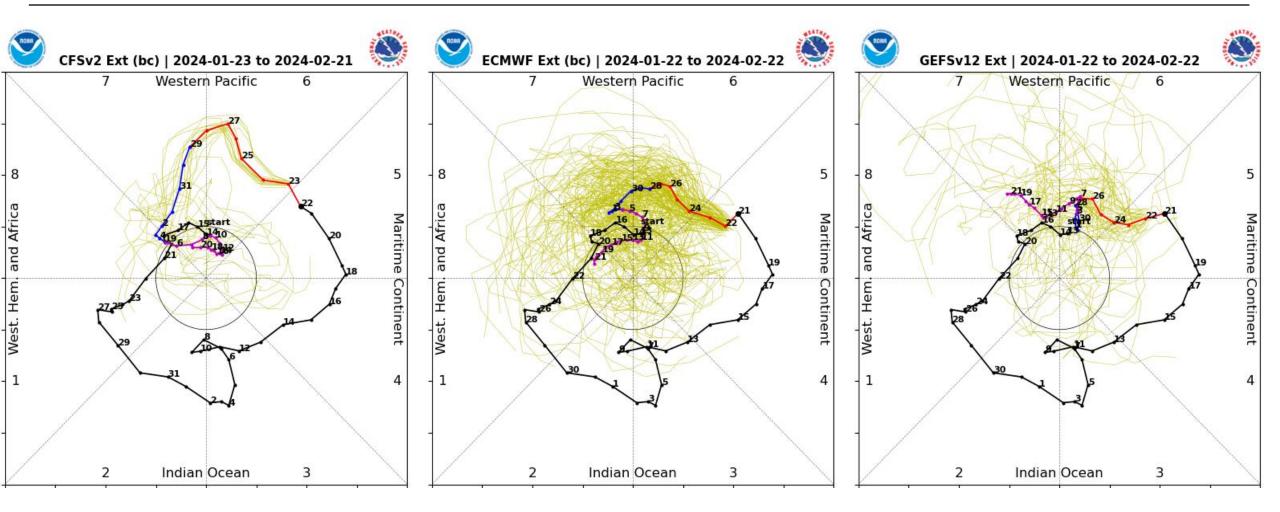
Issued: 01/23/2024
Forecaster: Barandiaran

200-hPa Velocity Potential Anomaly Maps:

- As the MJO moves into the Western Pacific interaction with the El Nino footprint switches from destructive in constructive interference.
- Suppressed convection becomes established in the Indian Ocean and moves steadily into the Maritime Continent in week-3 and beyond.

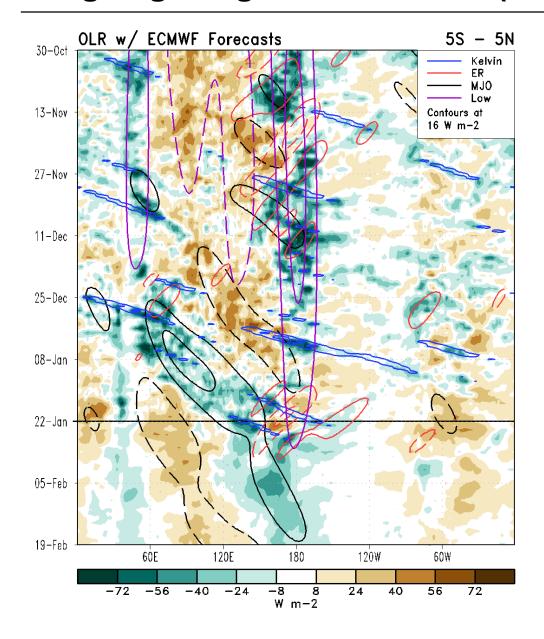


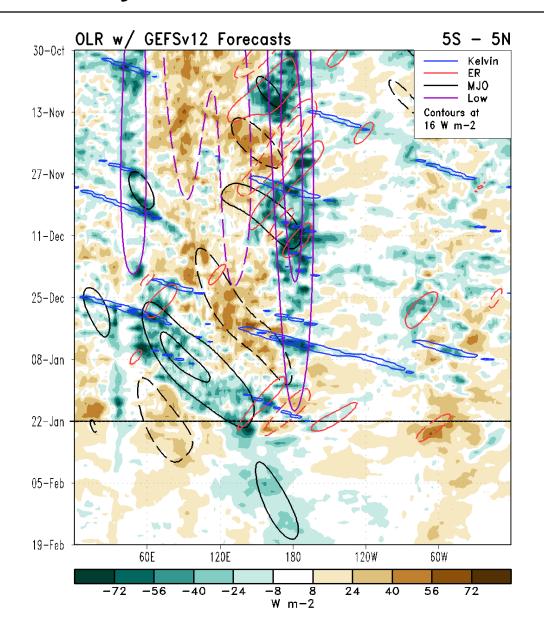
RMM Index Observations & Forecasts:



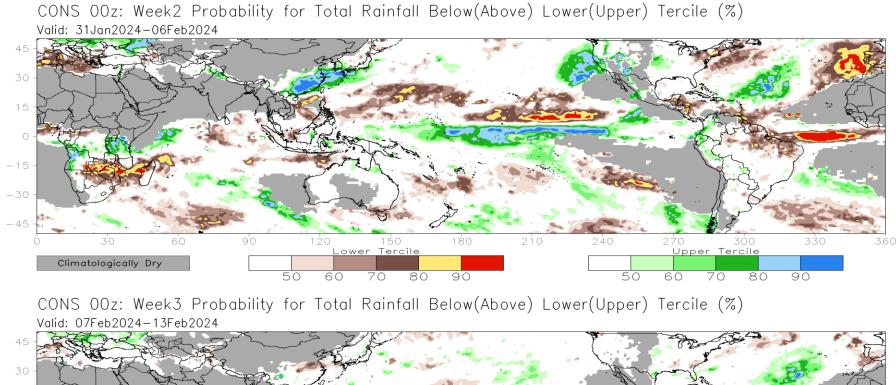
- There is good model consensus depicting continued eastward propagation of the RMM-signal during week-1.
- Solutions diverge during week-2 and beyond, but generally indicate a weakening of the RMM-signal and less orderly propagation, potentially due to interference with low-frequency forcing.

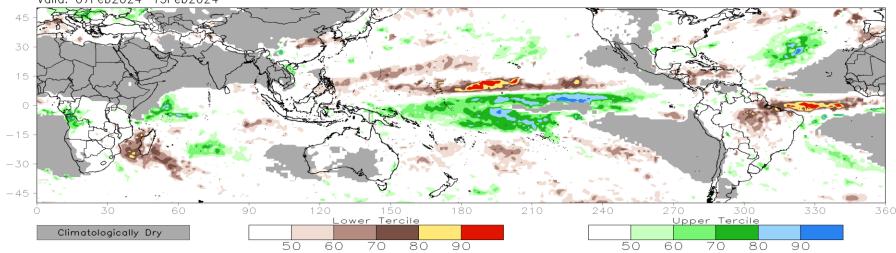
Outgoing Longwave Radiation (OLR) Anomaly Time/Lon Plots:



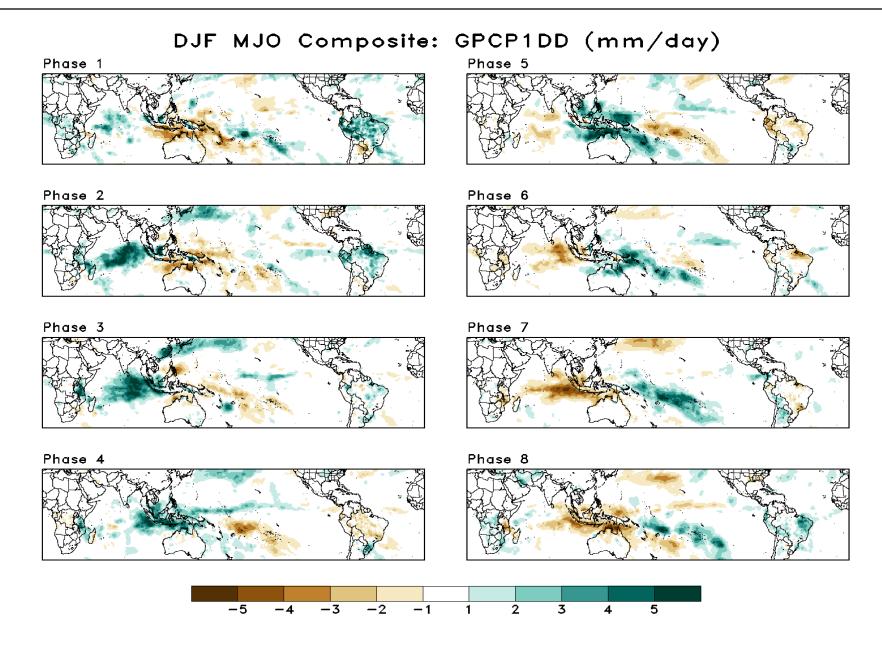


Consolidated Probabilistic Precipitation: Weeks 2 & 3

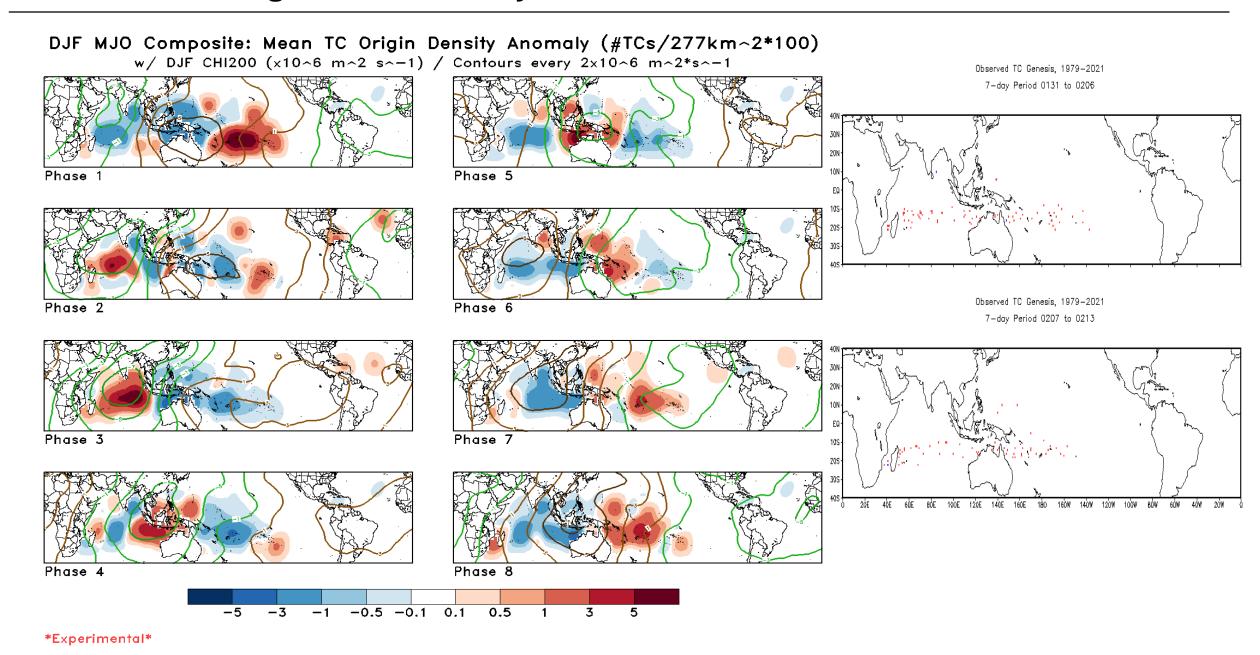




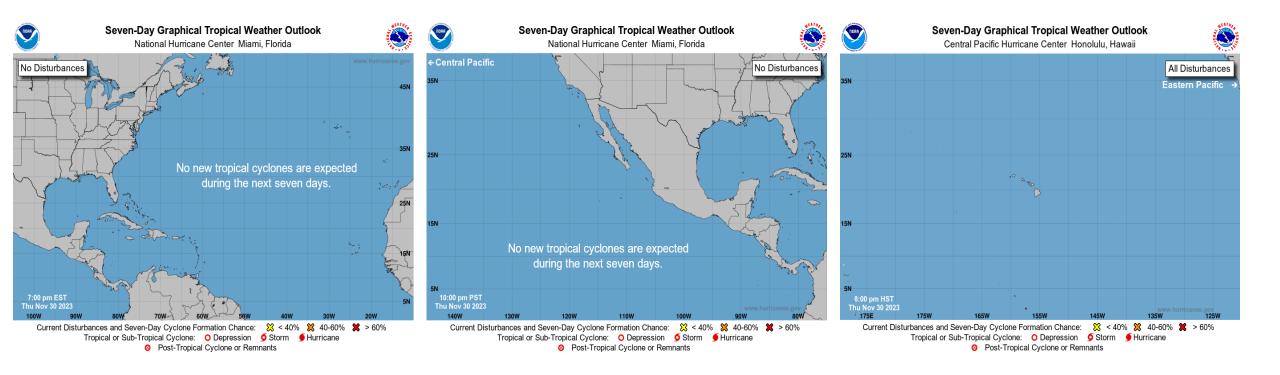
Historical Precipitation Anomalies By MJO Phase:



Historical TC Origin Anomalies By MJO Phase & Weeks 2+3 Genesis Climo:



Tropical Cyclone Monitoring/Forecast: NHC / CPHC

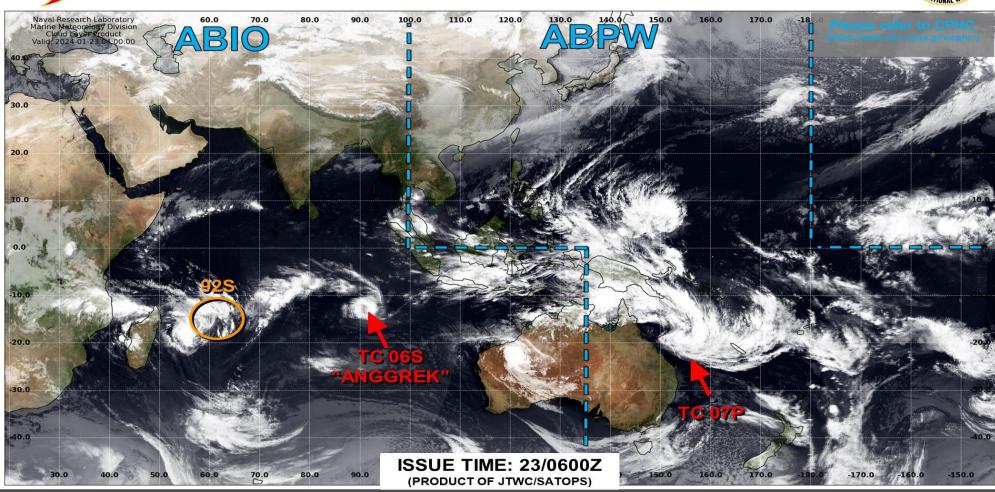


Tropical Cyclone Monitoring/Forecast: JTWC



JOINT TYPHOON WARNING CENTER





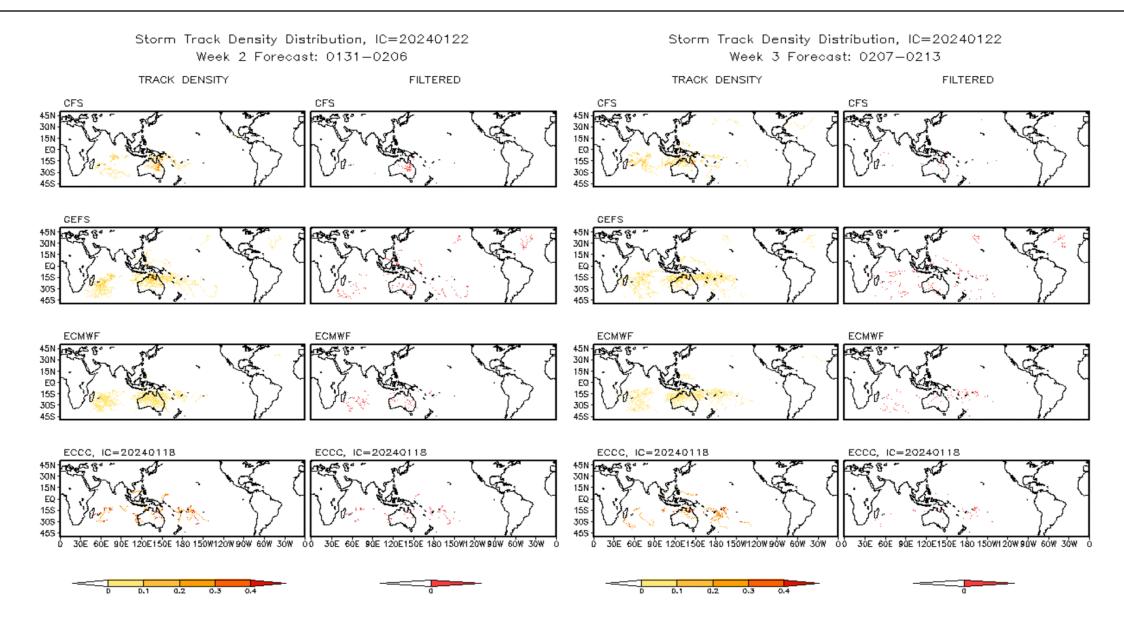








Multi-Model TC Track Densities: Weeks 2+3

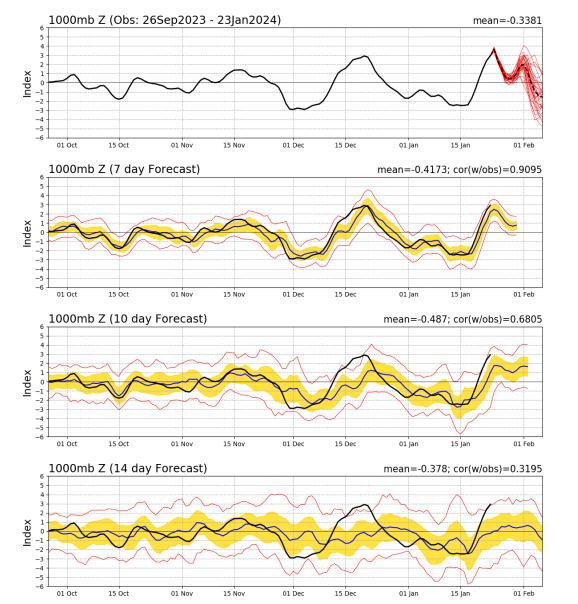


Teleconnection Indices: PNA / AO:

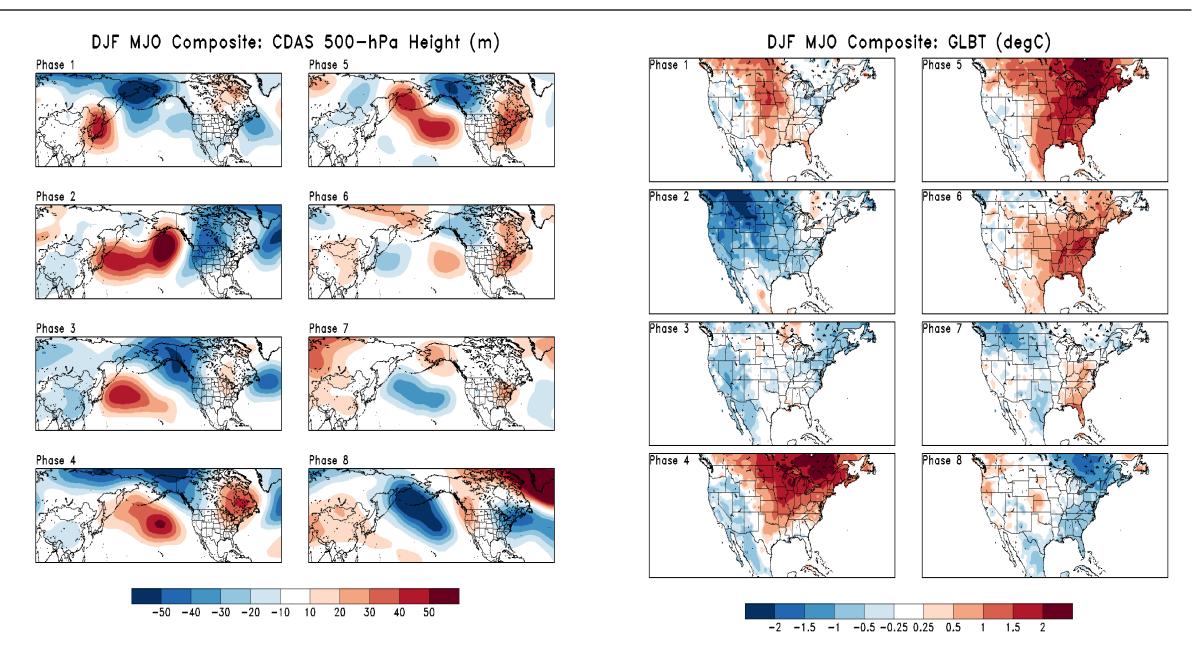
PNA Index: Observed & GEFS Forecasts

500mb Z (Obs: 26Sep2023 - 23Jan2024) mean=0.3532 15 Oct 01 Feb 01 Oct 01 Dec 15 Dec 01 Jan 15 Jan 500mb Z (7 day Forecast) mean=0.255; cor(w/obs)=0.949915 Oct 01 Oct 01 Jan 01 Feb 500mb Z (10 day Forecast) mean=0.1646; cor(w/obs)=0.804401 Oct 15 Oct 01 Dec 15 Dec 01 Jan 15 Jan 01 Feb 500mb Z (14 day Forecast) mean=0.1882; cor(w/obs)=0.5901 Oct 15 Oct 01 Nov 15 Nov 01 Dec 15 Dec 01 Jan 15 Jan 01 Feb

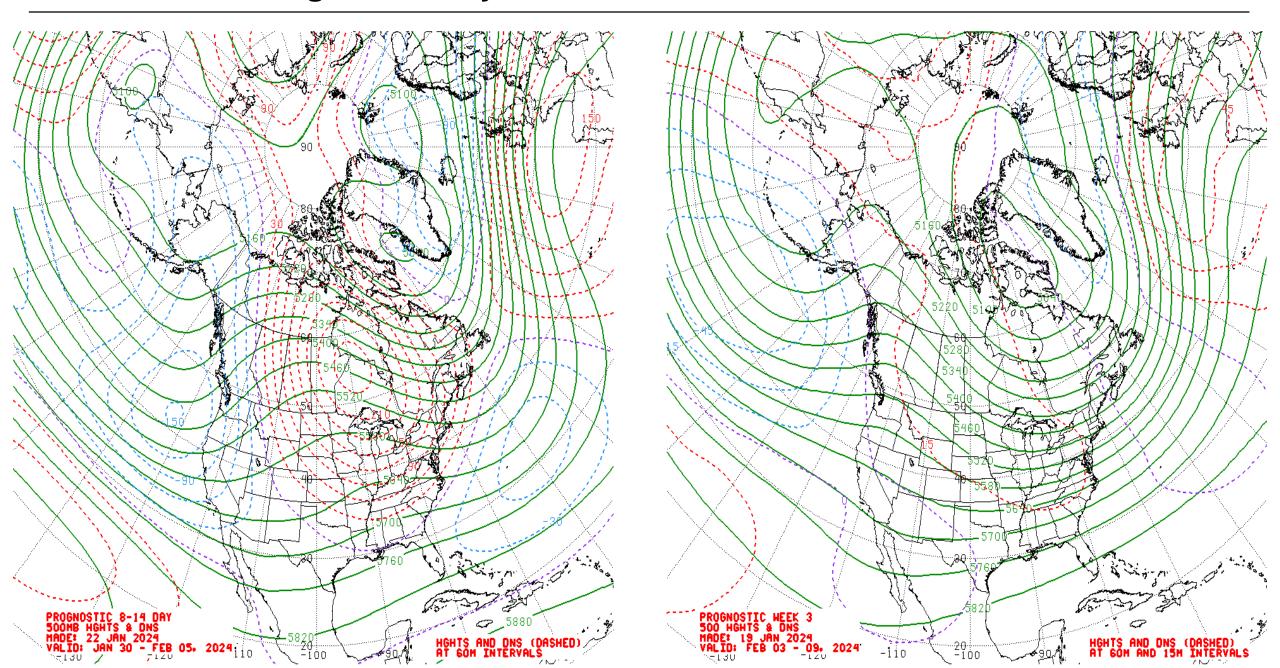
AO Index: Observed & GEFS Forecasts



Historical 500-hPa Height & U.S. Temperatures By MJO Phase:

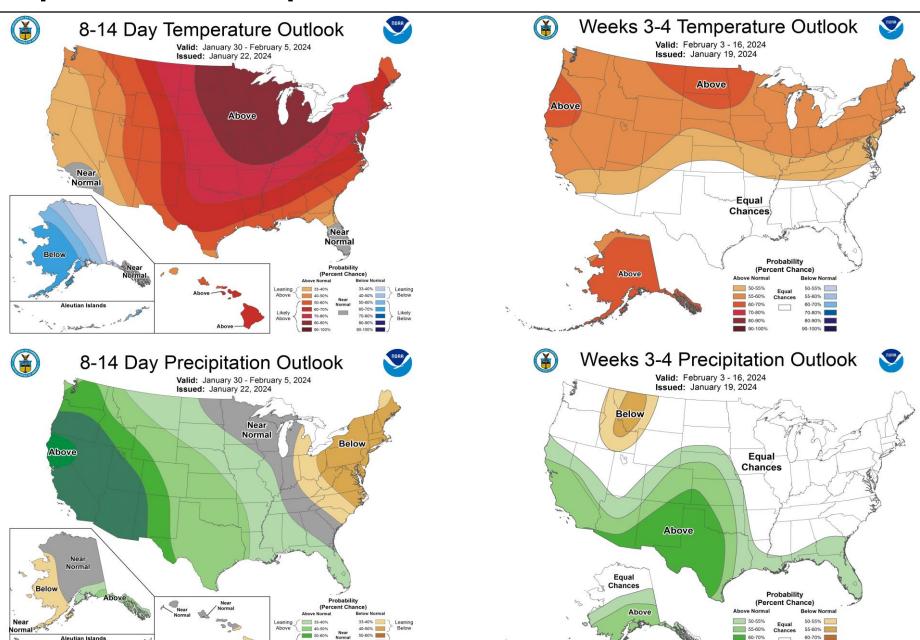


Mean 500-hPa Height Anomaly Forecasts: Weeks 2+3



Official Temperature & Precipitation Forecasts:

Above - Above



70-80%

90-100%

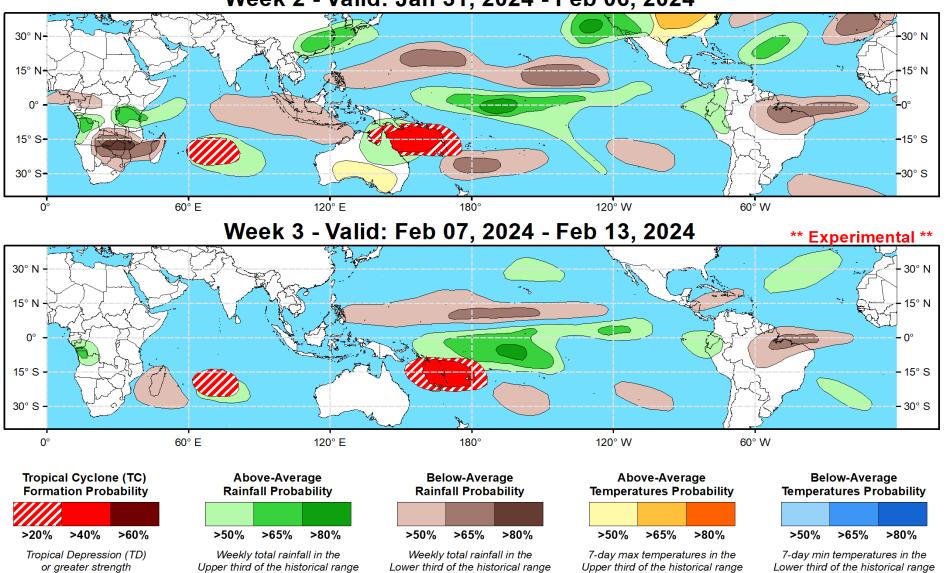


Global Tropics Hazards Outlook

Climate Prediction Center



Week 2 - Valid: Jan 31, 2024 - Feb 06, 2024



Issued: 01/23/2024

Forecaster: Barandiaran

This product is updated once per week and targets broad scale conditions integrated over a 7-day period for US interests only.

Consult your local responsible forecast agency.