



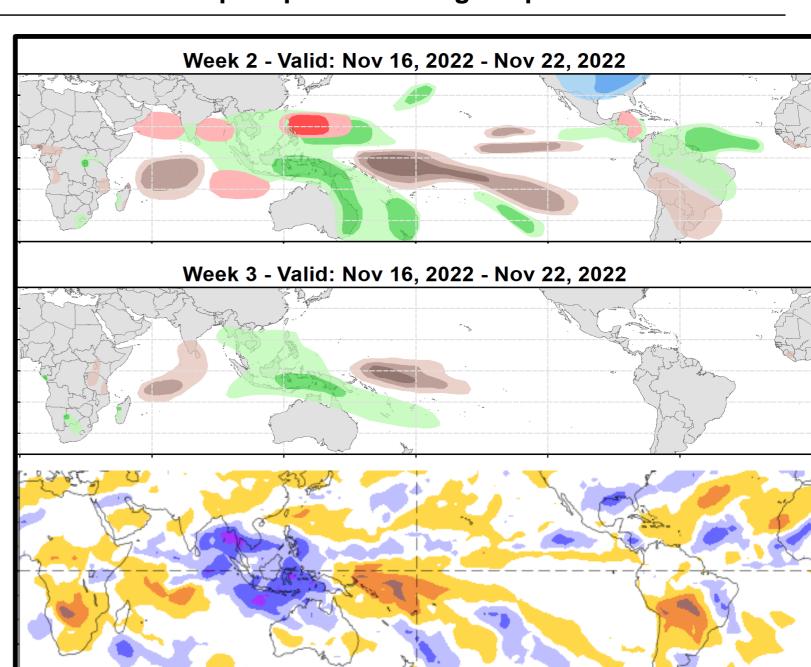
# Weeks 2-3 Global Tropics Hazards Outlook 11/22/2022

Danny Barandiaran

NWS / NCEP / Climate Prediction Center

## Outlook Review: TC development & anomalous precipitation during the past week

- No TCs in the last week, organized convection occurred over Western Pacific, Bay of Bengal and Southern Indian Ocean
- Notable wet signal over Maritime Continent



### **Synopsis of Climate Modes:**

#### ENSO: (Nov 10, 2022 Update) next update on Thursday, Dec 8<sup>th</sup>

- ENSO Alert System Status: <u>La Niña Advisory</u>
- La Niña is expected to continue, with chances for La Niña gradually decreasing from 76% in the coming season to 57% of ENSO-neutral during Feb-Apr 2022-23.

#### MJO and other subseasonal tropical variability:

- The RMM index indicates the MJO has increased in amplitude over the last week and the signal has continued to steadily propagate eastward into the Western Pacific.
- There is generally good agreement among the dynamical models favoring rapid eastward propagation of the convective envelope during week-1, followed by a weakening of the MJO signal with destructive interference from La Nina base state. In the extended range there is some indication of the MJO signal reemerging over the Indian Ocean and Maritime Continent later in week-3.
- Strong La Nina base state will provide a favorable environment for tropical cyclone (TC) genesis around the Maritime Continent for both weeks 2 and 3.

#### **GTH Outlook:**

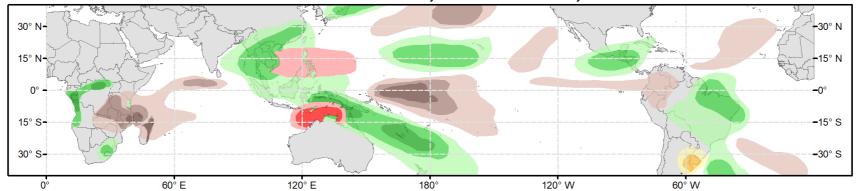


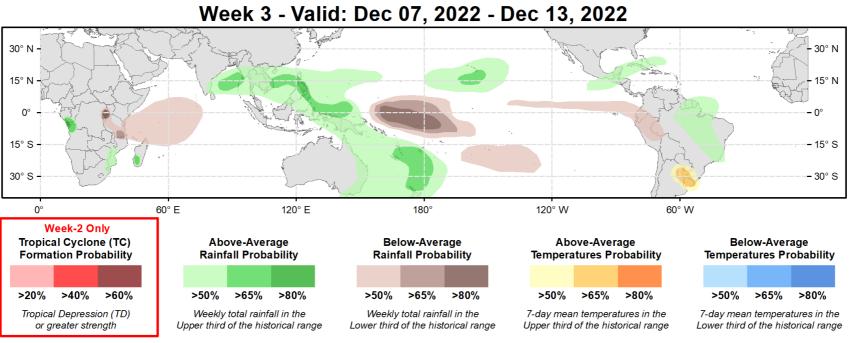
#### Global Tropics Hazards Outlook

Climate Prediction Center



Week 2 - Valid: Nov 30, 2022 - Dec 06, 2022

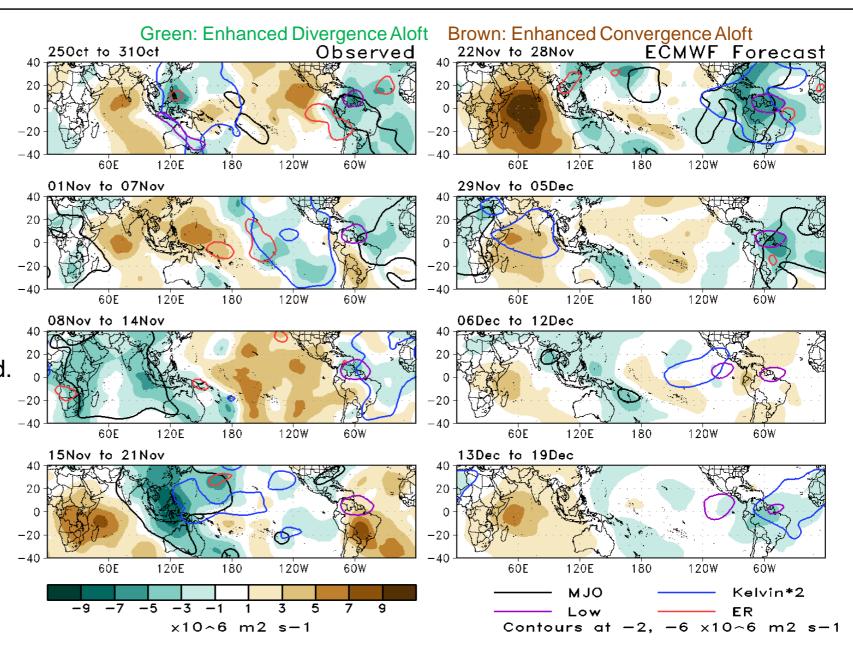




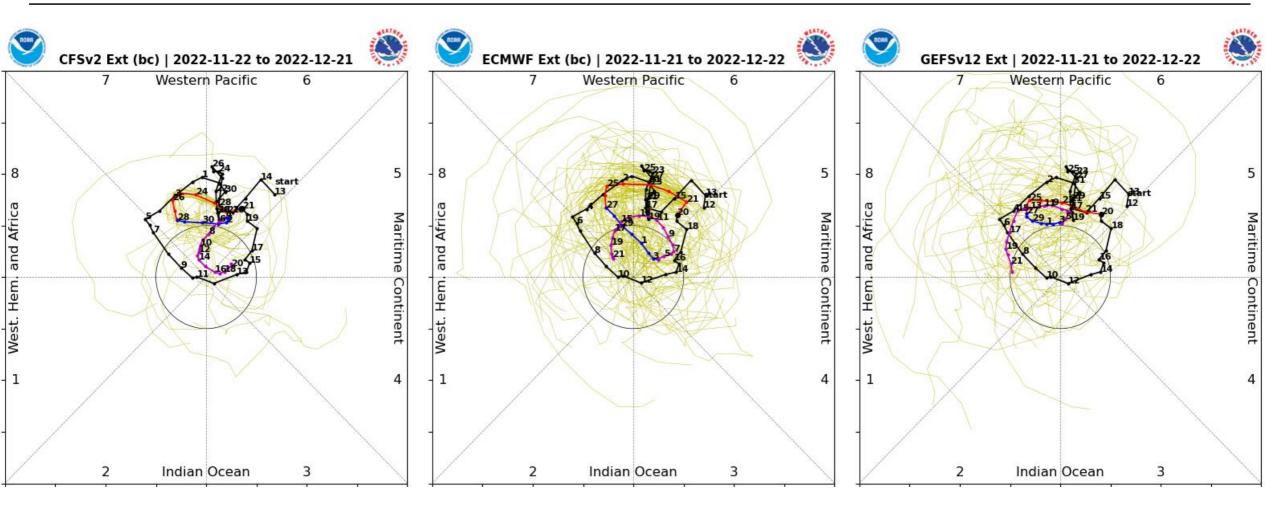
Issued: 11/22/2022 Forecaster: Barandiaran

#### 200-hPa Velocity Potential Anomaly Maps:

- A secondary envelope of enhanced conditions is favored during week-1 over the Americas, while convection in the eastern Hemisphere diminishes.
- Subsidence over the western Indian Ocean is an enduring feature for entire forecast period.

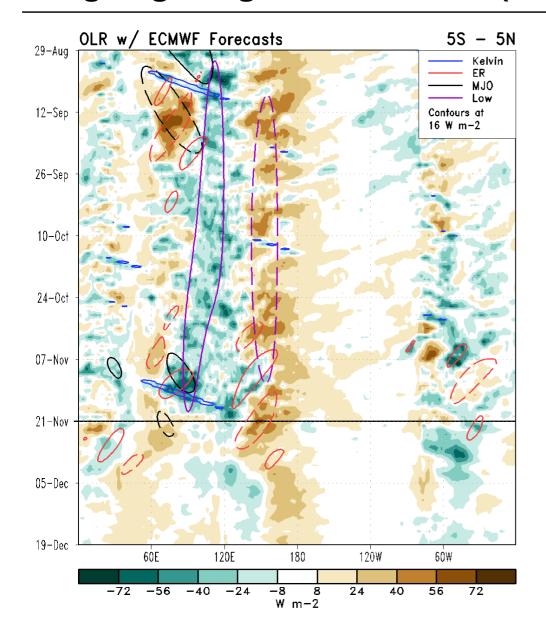


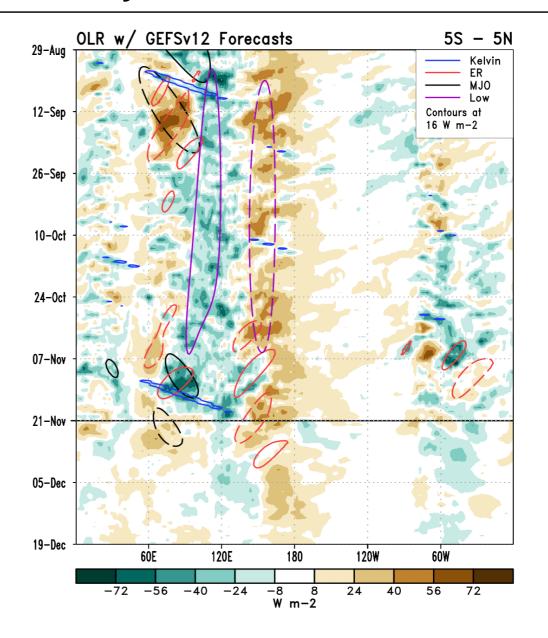
#### **RMM Index Observations & Forecasts:**



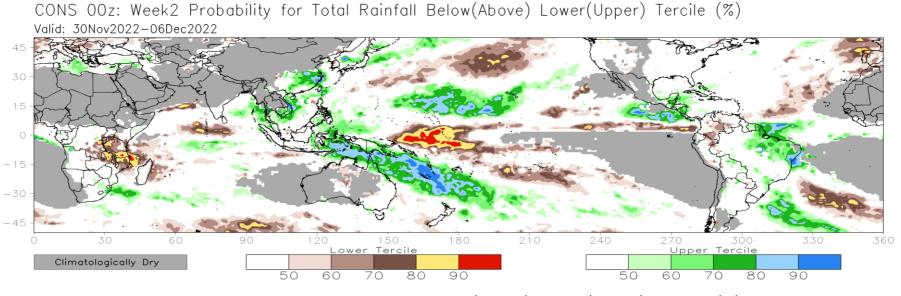
- •Good agreement exists among the dynamical models favoring rapid Kelvin wave-like activity over the Western Pacific during week-1 before the signal weakens and moves back towards the right half of the RMM diagram within the unit circle during week 2. Model solutions diverge significantly for week 3.
- •GEFS and BOMM both favor a more coherent RMM signal in phases 8-3, while other models push signal near the center of the unit circle.

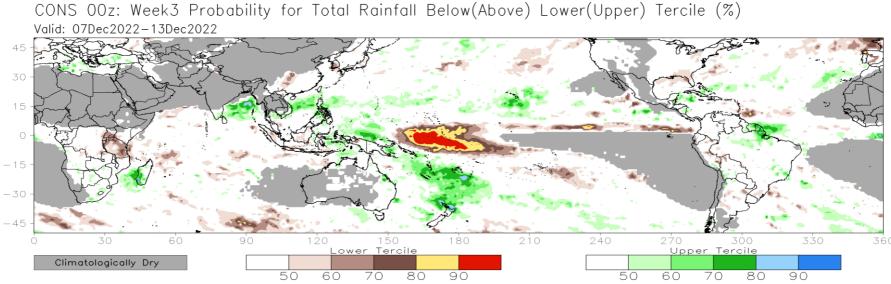
## **Outgoing Longwave Radiation (OLR) Anomaly Time/Lon Plots:**



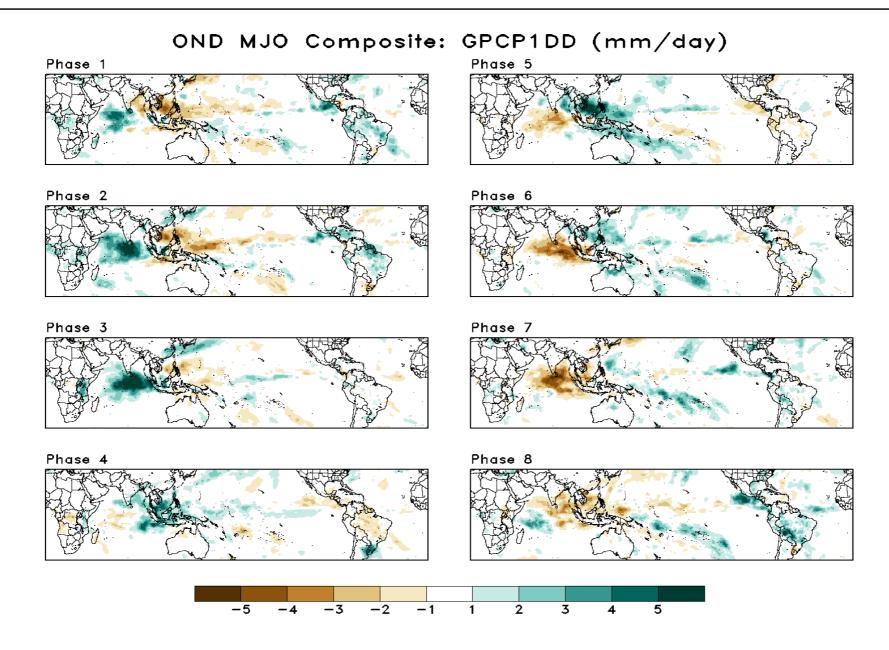


## Consolidated Probabilistic Precipitation: Weeks 2 & 3

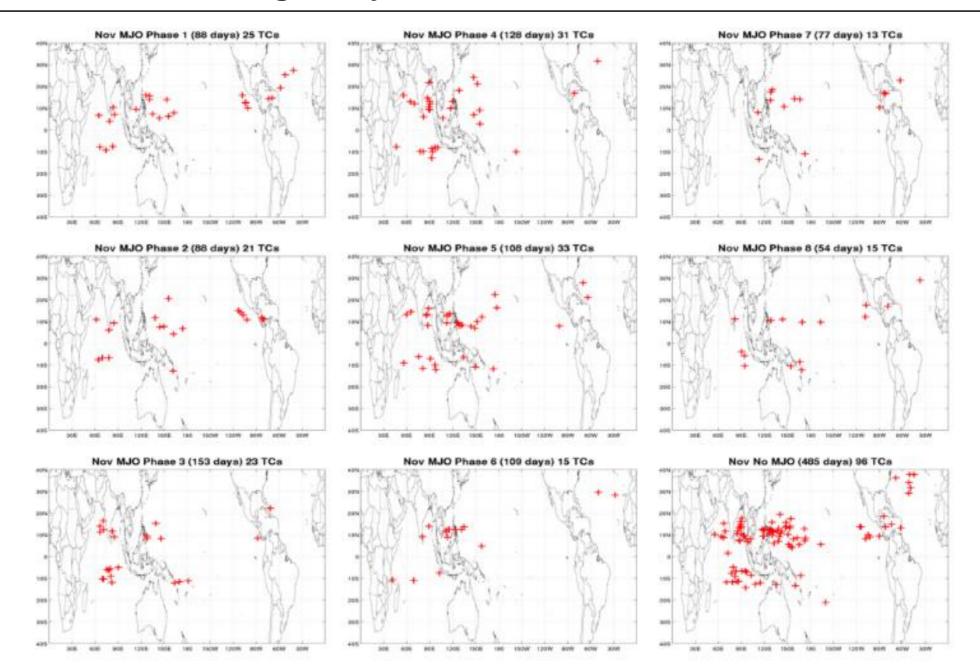




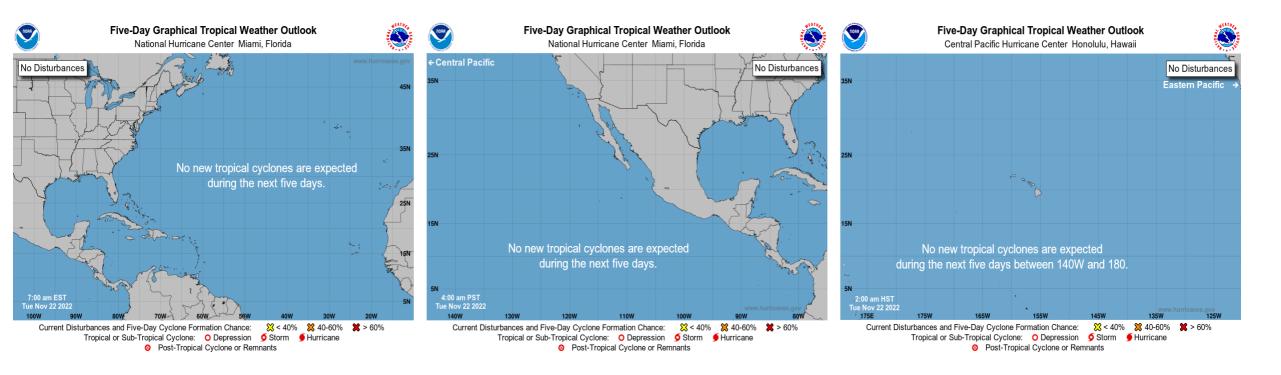
## **Historical Precipitation Anomalies By MJO Phase:**



## **Historical TC Genesis Origins By MJO Phase:**



## **Tropical Cyclone Monitoring/Forecast: NHC**

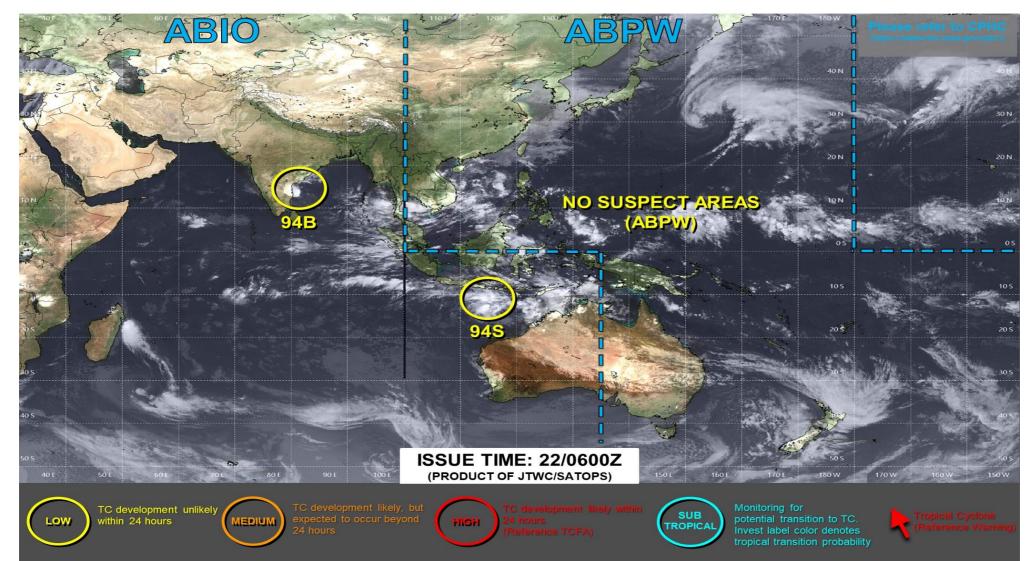


## **Tropical Cyclone Monitoring/Forecast: JTWC**

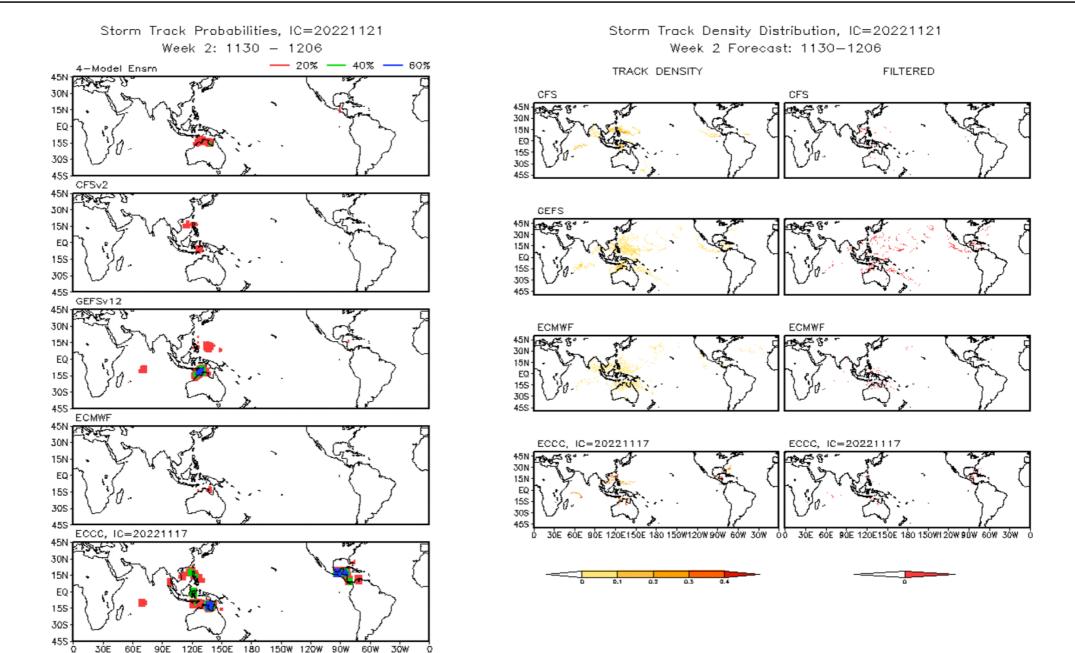


#### **JOINT TYPHOON WARNING CENTER**

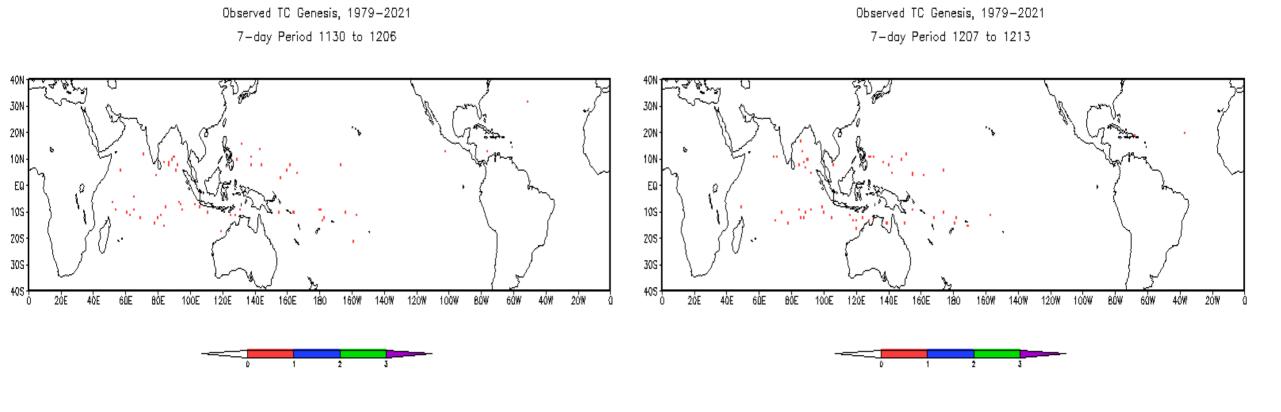




#### Multi-Model TC Track Probabilities/Densities: Week-2



## TC Climatological Genesis: Weeks 2 & 3

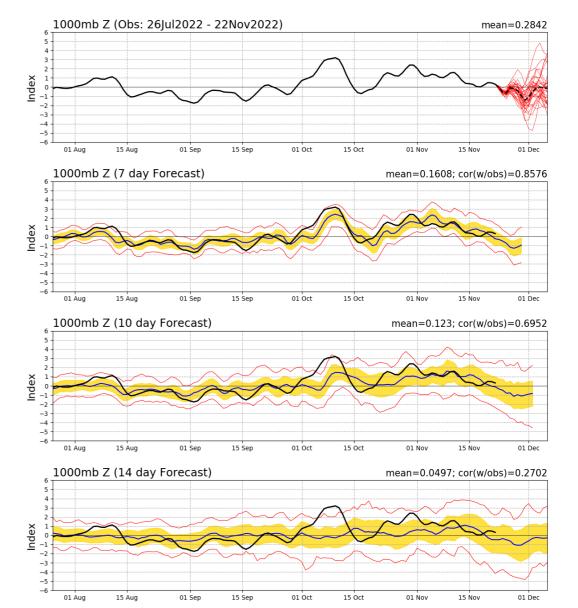


#### **Teleconnection Indices: PNA / AO:**

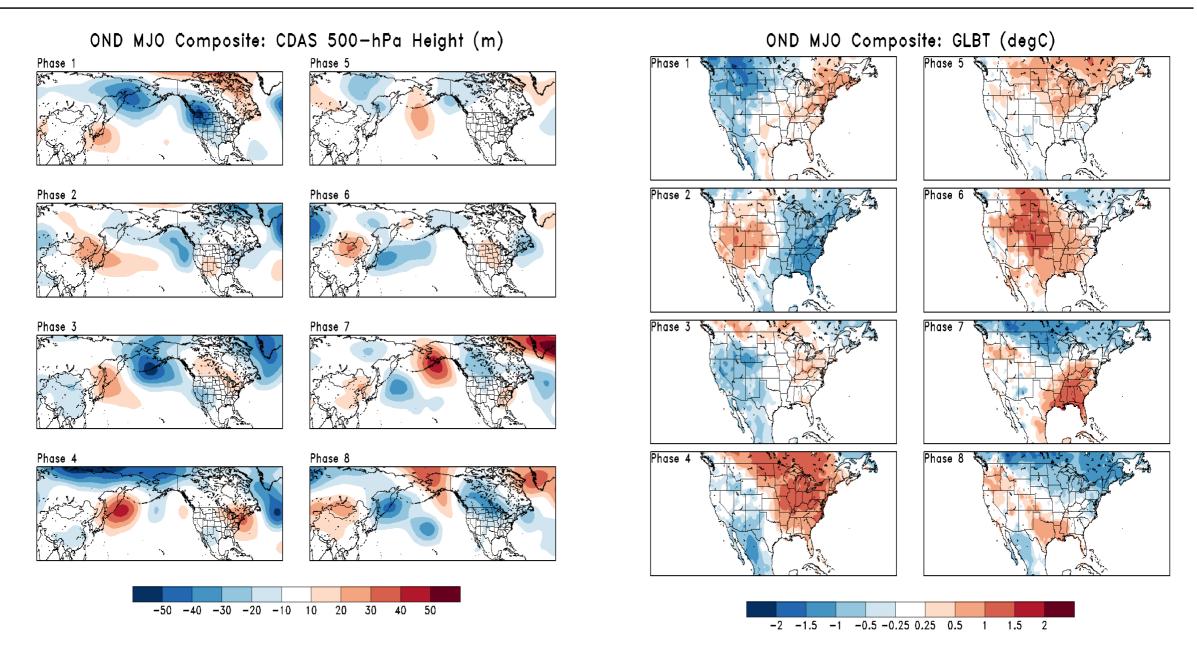
#### **PNA Index: Observed & GEFS Forecasts**

#### 500mb Z (Obs: 26Jul2022 - 22Nov2022) mean=0.0058 15 Aug 15 Sep 01 Oct 15 Oct 500mb Z (7 day Forecast) mean=0.0842; cor(w/obs)=0.898315 Oct 500mb Z (10 day Forecast) mean=0.0563; cor(w/obs)=0.666901 Aug 15 Aug 01 Sep 15 Sep 01 Oct 15 Oct 500mb Z (14 day Forecast) mean=0.1363; cor(w/obs)=0.521815 Aug 15 Oct 01 Nov 01 Dec 01 Aug 01 Sep 15 Sep 01 Oct

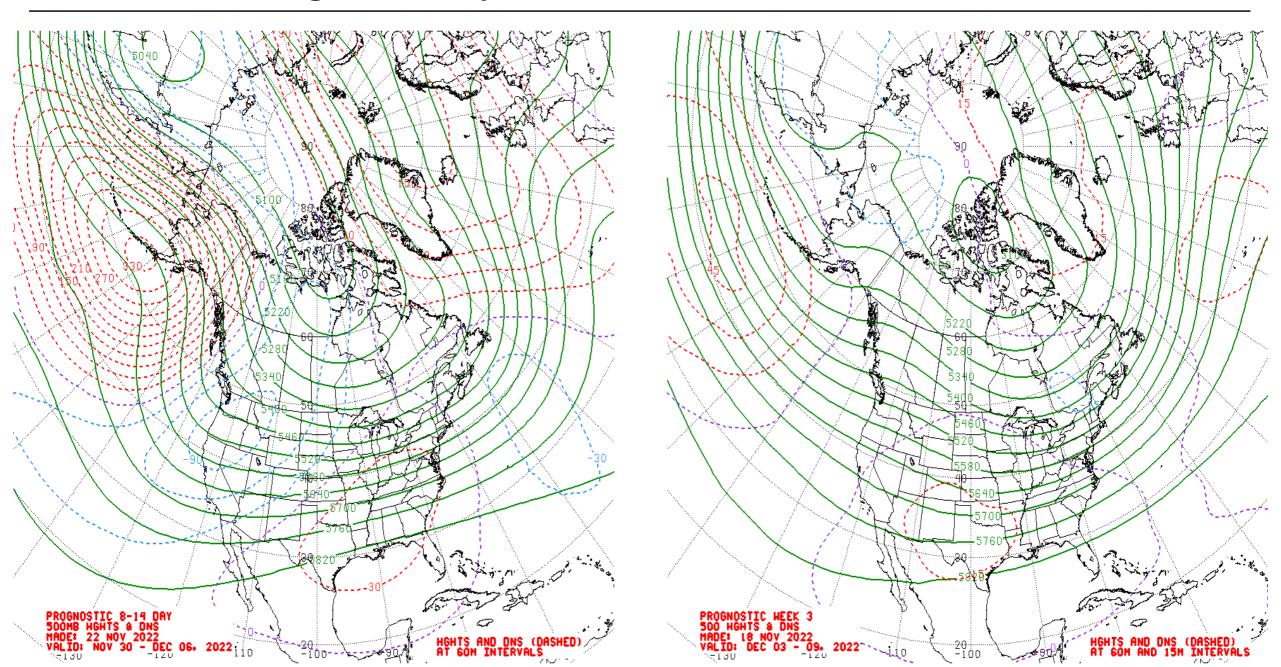
#### **AO Index: Observed & GEFS Forecasts**



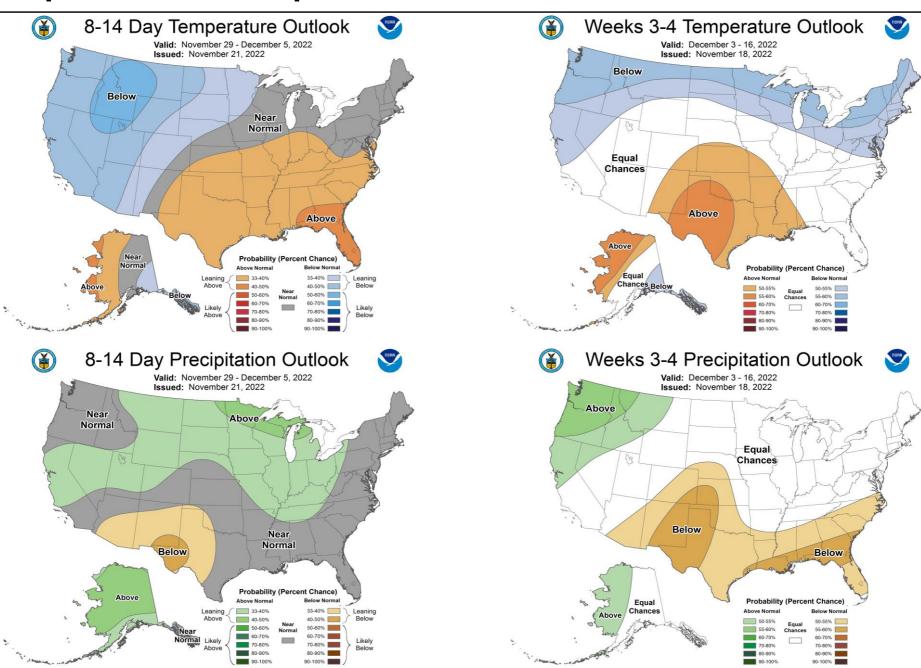
## Historical 500-hPa Height & U.S. Temperatures By MJO Phase:



## **Mean 500-hPa Height Anomaly Forecasts:**



### **Official Temperature & Precipitation Forecasts:**



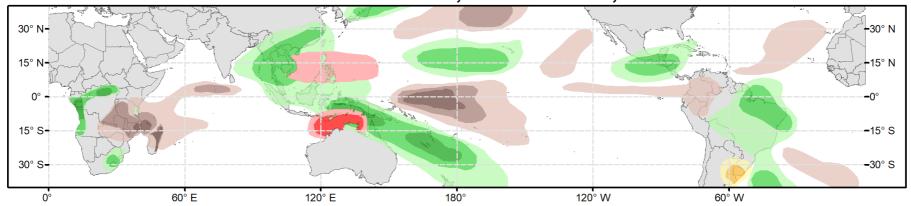


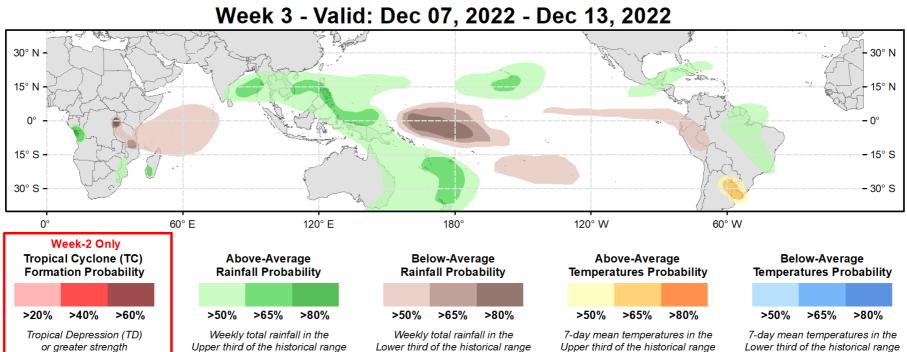
#### Global Tropics Hazards Outlook

Climate Prediction Center



Week 2 - Valid: Nov 30, 2022 - Dec 06, 2022





Issued: 11/22/2022

This product is updated once per week and targets broad scale conditions integrated over a 7-day period for US interests only.

Consult your local responsible forecast agency.

Forecaster: Barandiaran