A Modernized Geographic Approach to S2S Forecasting

Dan Pisut Esri Living Atlas dpisut@esri.com

GIS Technology Is Advancing Rapidly

Integrating and Leveraging Many Innovations

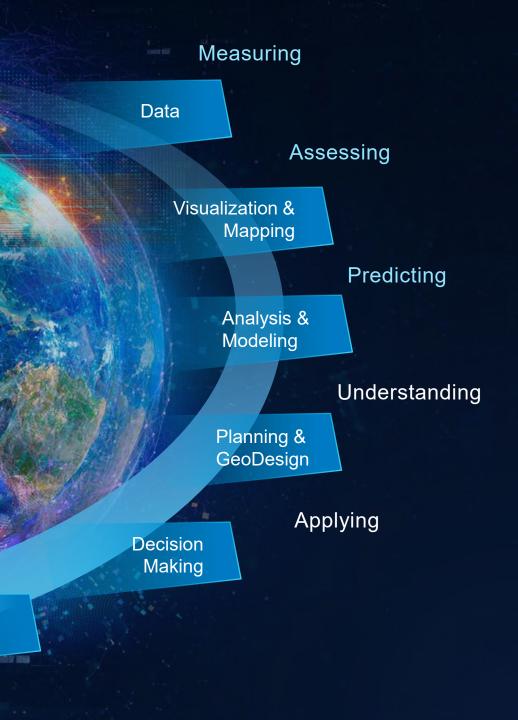


IoT

GIS Enables The Geographic Approach

Providing a Process and Framework . . .

. . For Applying Geographic Knowledge Widely



Action

Jupyter Notebook Integration for Modeling and Automation



Where will climate shift agricultural areas?

Is tornado activity trending in at-risk populated areas?

 \odot

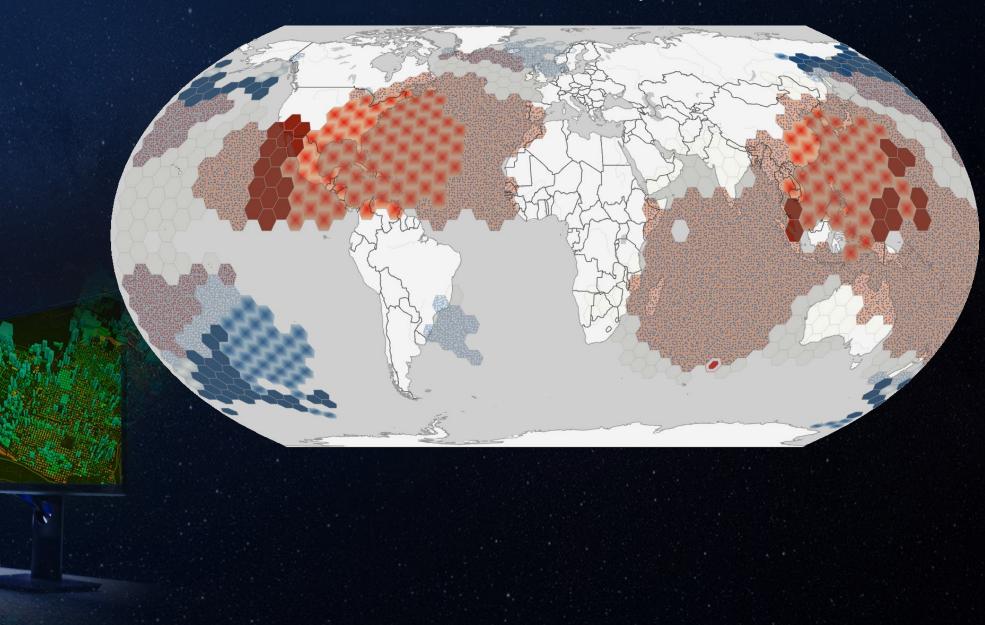
 \bigcirc -

0

80

...how about the conditions?

Can we examine sub-basin activity in hurricanes?

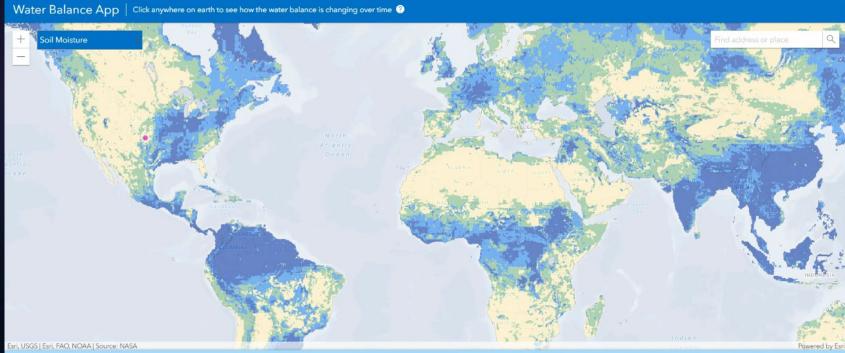


GIS Is Increasingly Becoming Interconnected

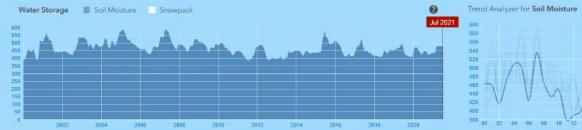
Creating a GeoCollaboration Infrastructure



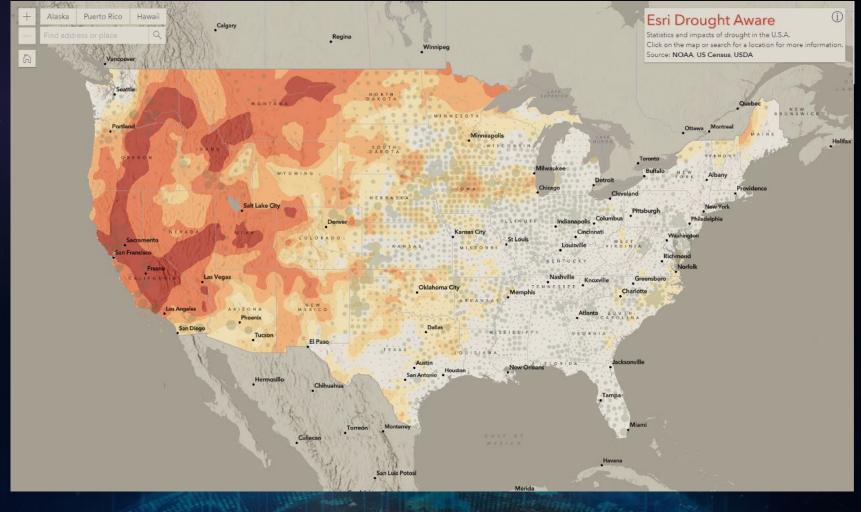
Collaboration, Workflows and Decision Making



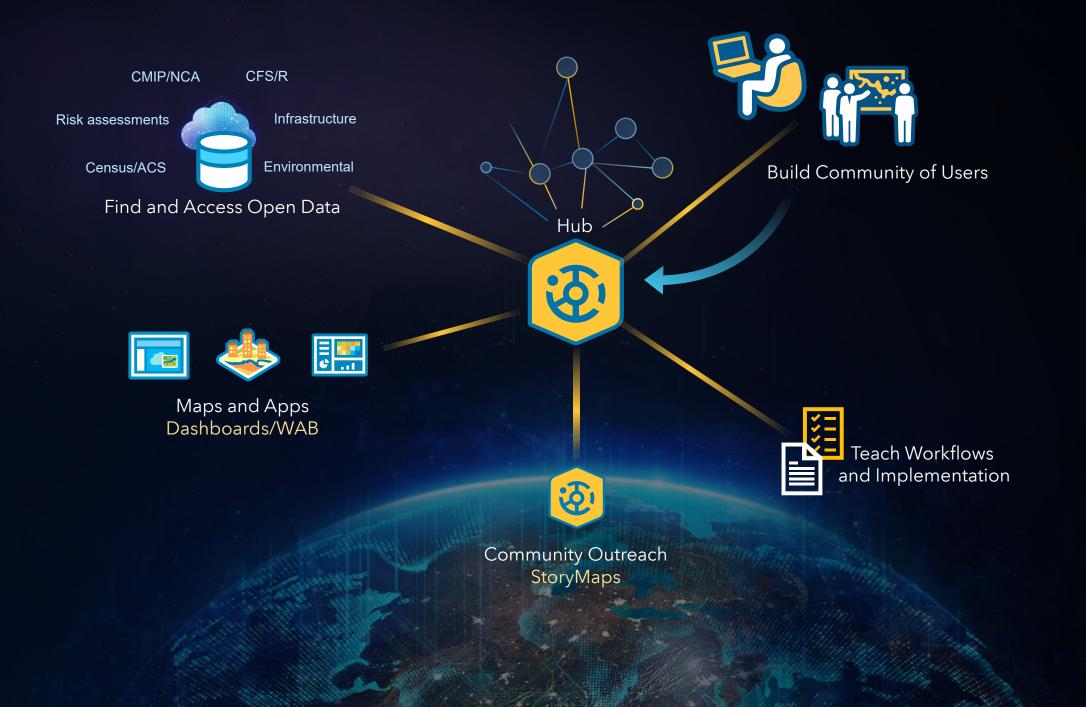




July







Space-Time Pattern Mining with Seasonal Forecasts