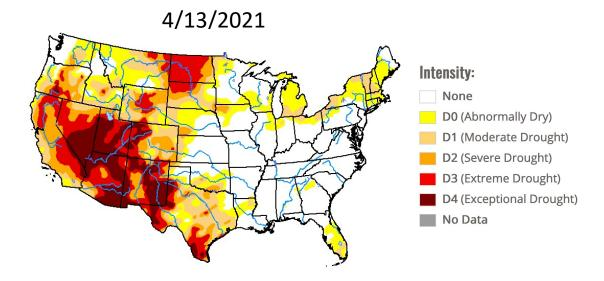
The 2020-21 Southwestern U.S. Drought A Preliminary Study on Its Causes and Prediction

Hailan Wang, Arun Kumar, Brad Pugh, Mingyue Chen, Bala Narapusetty NOAA/NWS Climate Prediction Center

NOAA 46th Climate Diagnostics and Prediction Workshop October 27, 2021

U.S. Drought Monitor

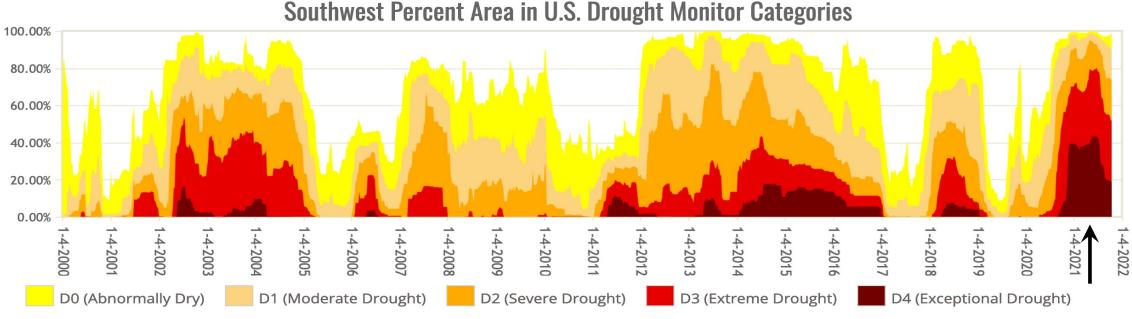


The 2020-21 Southwest U.S. Drought

• Drought coverage and severity are unprecedented in the USDM record

Southwest US: Percent Area in US Drought Monitor Categories

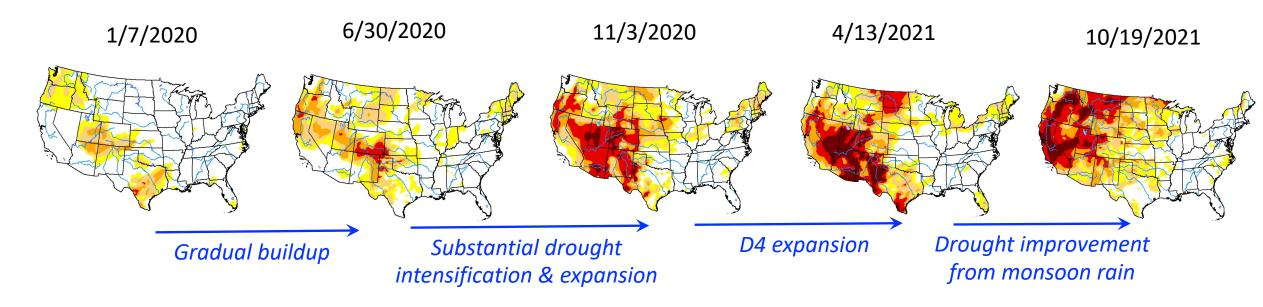
Week	None	D0-D4	D1-D4	D2-D4	D3-D4	D4	DSCI
2021-04-13	1.24	98.76	97.15	89.87	69.84	39.02	395

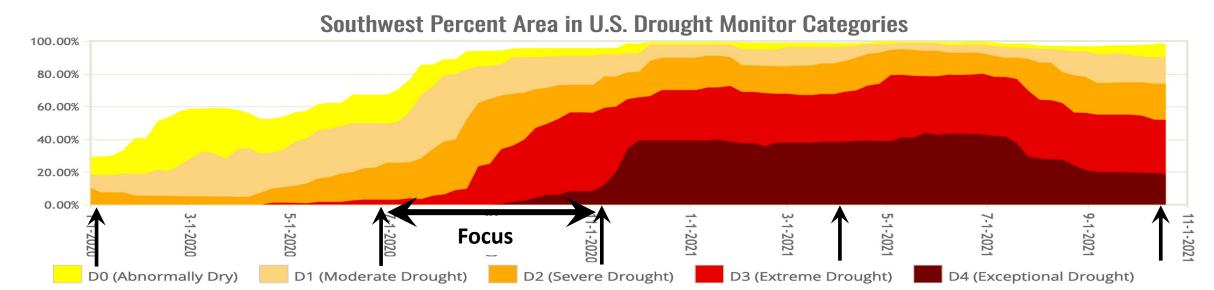


https://droughtmonitor.unl.edu/CurrentMap.aspx

2

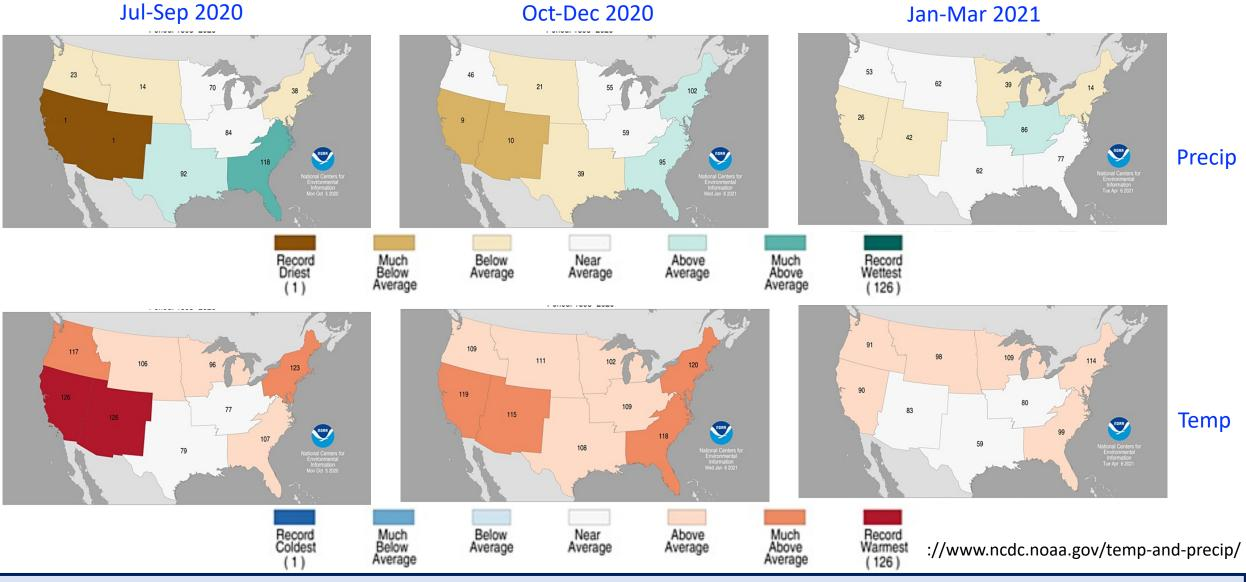
U.S. Drought Monitor: Temporal Evolution





https://droughtmonitor.unl.edu/CurrentMap.aspx

Precip and Temp Rank (relative to 1895-2020)



US Southwest:

> Jul-Sep 2020: record driest and warmest. Oct 2020-Mar 2021: below-average P and above-average T continued

Effect of P and T Anomalies (Jul-Oct 2020) on Drought Evolvement

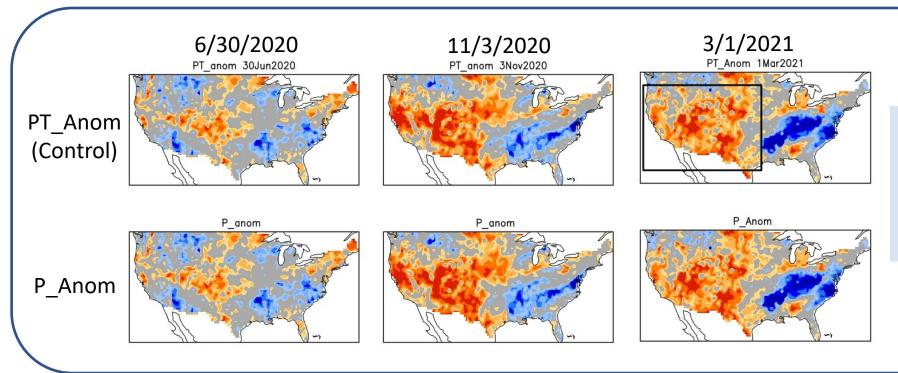
Objective: Assess the effect of observed P and T anomalies during <u>Jul-Oct2020</u> on the concurrent and subsequent evolution of land surface anomalies
Model: VIC land surface model
Region of forcing variations: CONUS west of 94°W
Model output: focus on soil moisture percentile

VIC Experiments	P forcing Jul-Oct2020	T forcing Jul-Oct2020	
PT_Anom (Control)	Obs	Obs	
P_Anom	Obs	Clim	
T_Anom	Clim	Obs	
PT_Clim	Clim	Clim	

Effect of P and T Anomalies (Jul-Oct 2020) on Drought Evolvement

Objective: Assess the effect of observed P and T anomalies during <u>Jul-Oct2020</u> on the concurrent and subsequent evolution of land surface anomalies
Model: VIC land surface model
Region of forcing variations: CONUS west of 94°W
Model output: focus on soil moisture percentile

VIC Experiments	P forcing Jul-Oct2020	T forcing Jul-Oct2020	
PT_Anom (Control)	Obs	Obs	
P_Anom	Obs	Clim	
T_Anom	Clim	Obs	
PT_Clim	Clim	Clim	

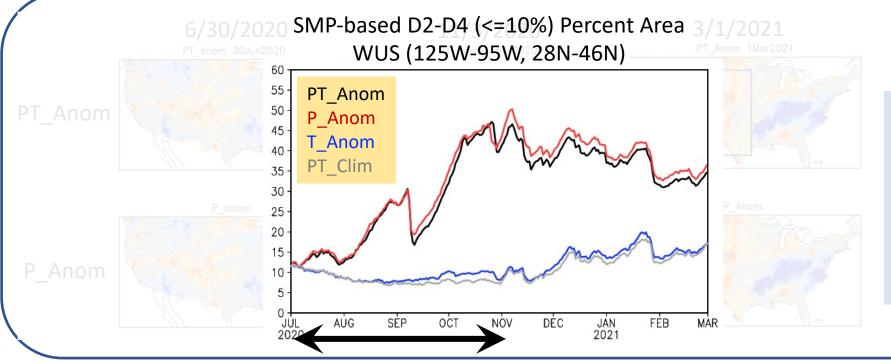


The P deficits during Jul-Oct 2020 played a key role in rapidly drying local soil moisture, intensifying and shaping the southwest U.S. drought.

Effect of P and T Anomalies (Jul-Oct 2020) on Drought Evolvement

Objective: Assess the effect of observed P and T anomalies during <u>Jul-Oct2020</u> on the concurrent and subsequent evolution of land surface anomalies *Model:* VIC land surface model *Region of forcing variations*: CONUS west of 94°W *Model output*: focus on soil moisture percentile

VIC Experiments	P forcing Jul-Oct2020	T forcing Jul-Oct2020	
PT_Anom (Control)	Obs	Obs	
P_Anom	Obs	Clim	
T_Anom	Clim	Obs	
PT_Clim	Clim	Clim	



- The P deficits during Jul-Oct 2020 played a key role in rapidly drying local soil moisture, intensifying and shaping the southwest U.S. drought.
- The effect of T warming is overall modest.

North American Monsoon: JAS2020



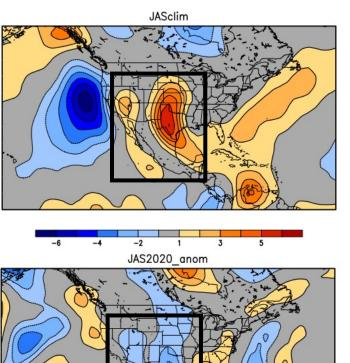
Climatologically, the North American monsoon in CONUS:

- runs from July through September each year,
- ➤ is characterized by a shift in the prevailing wind direction.

2020 monsoon:

- Features substantially weakened southerlies and reduced northward inland moisture transport to the southwest U.S.
- Circulation anomalies largely maintained by diabatic heating anomalies

NCEP/NCAR Reanalysis: V850mb



JAS_Clim

JAS2020_Anom

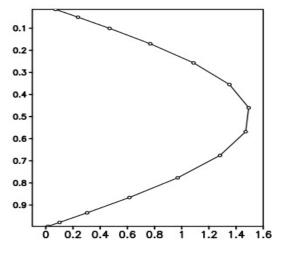
Q: Which regional heating anomalies are most effective in driving the JAS2020 weakened low-level southerly in the monsoon region?

Tool: Stationary Wave Model (SWM) **Forcing**: Idealized latent heating anomalies

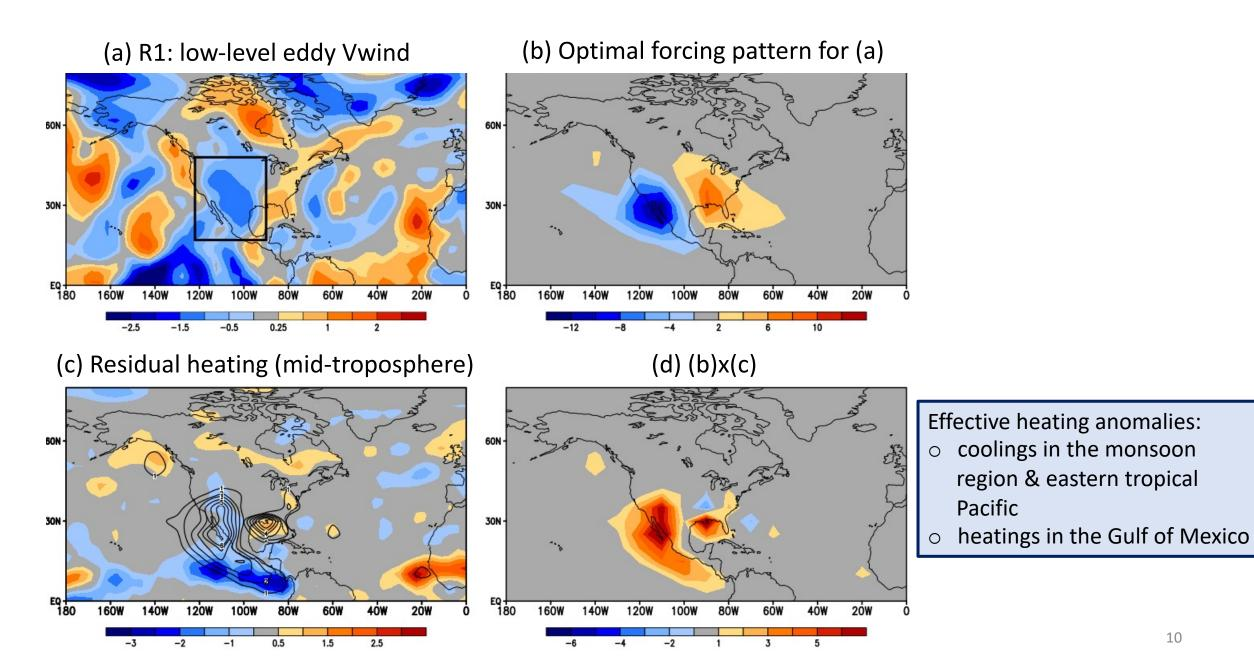
➢ Width (20lon, 10lat), peak (1.5K) in the middle troposphere Experiment: Consists of 1188 (36x33) SWM runs, forced with an idealized heating anomaly imposed every 10 longitudes and 5 latitudes across the globe

Calculation: Compute inner product between the SWM response and circulation anomaly of interest, and place it at the heating location (Schubert et al. 2011)

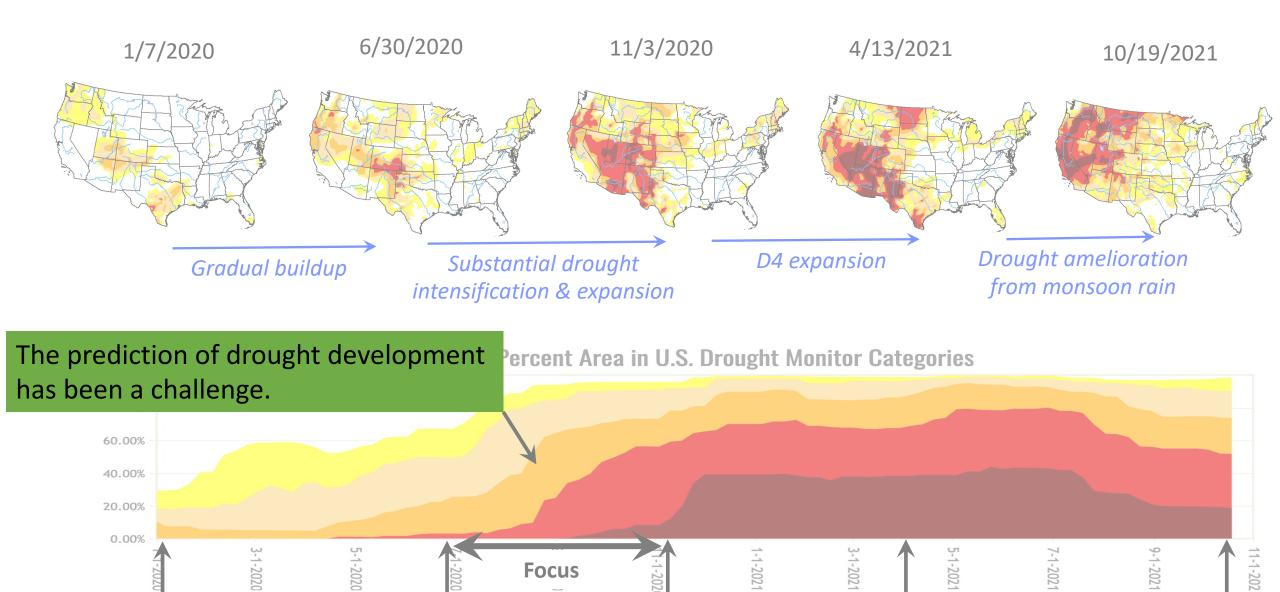
Vertical profile of the idealized heating anomaly



Optimal Forcing Pattern Analysis (Heating): JAS



Drought Prediction and Predictability



D2 (Severe Drought)

Focus

D1 (Moderate Drought)

D0 (Abnormally Dry)

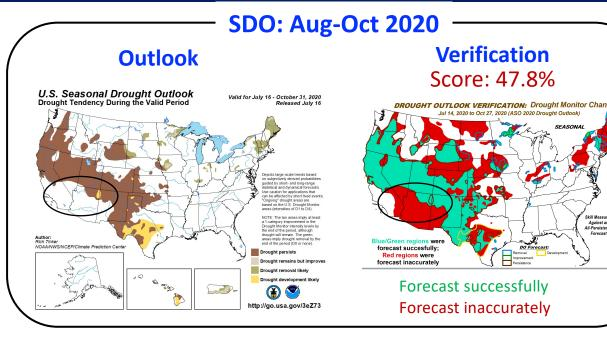
https://droughtmonitor.unl.edu/CurrentMap.aspx

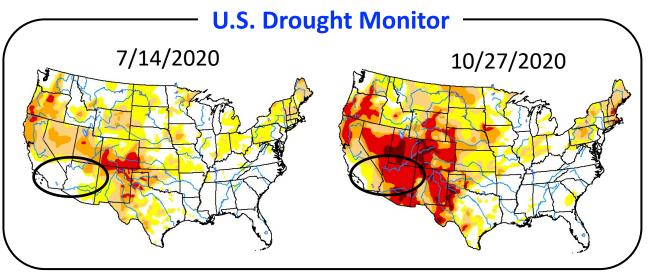
D4 (Exceptional Drought)

11

D3 (Extreme Drought)

Drought Prediction and Predictability: CPC Seasonal Drought Outlook (SDO)





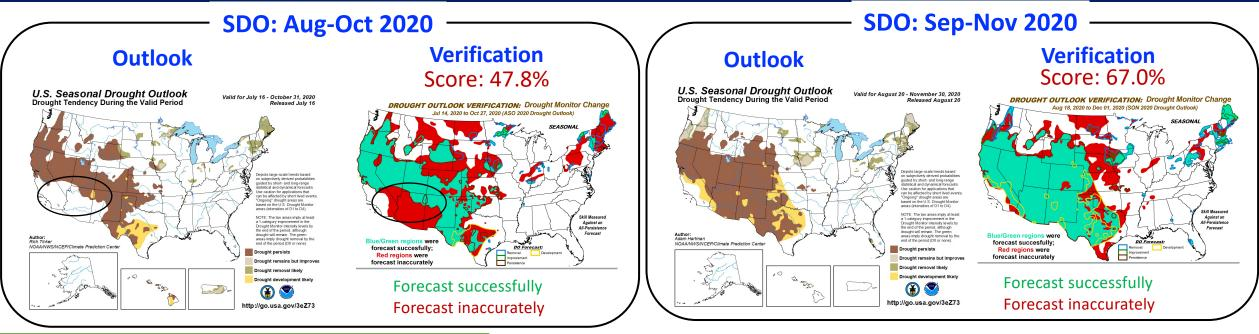
CPC Seasonal Drought Outlook (SDO)

- Shows drought tendency
 - 4 categories: persist, remain but improve, develop, remove

Production

- Initialized using the most recent USDM
- Produced by integrating dynamical forecasts, climatologies and analogs, and feedback from stakeholders
- Verification
 - Compare SDO with U.S. drought monitor changes

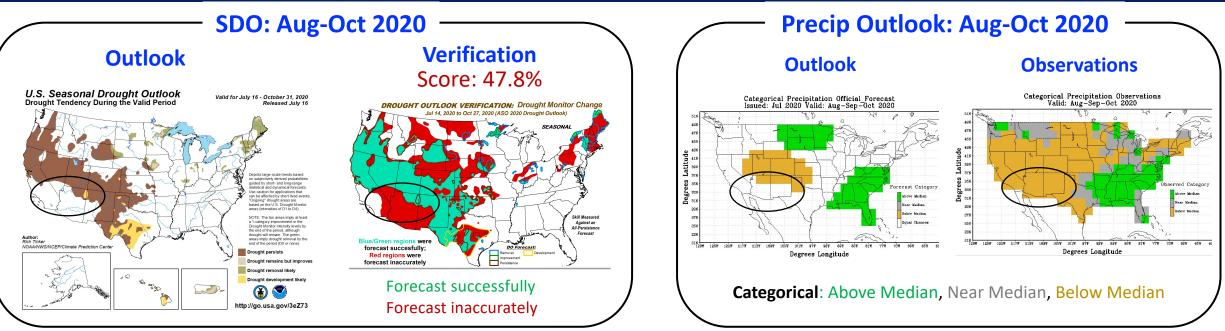
Drought Prediction and Predictability: CPC Seasonal Drought Outlook (SDO)



The prediction of drought development has been a challenge. SDO for Aug-Oct 2020 is less skillful than for Sep-Nov 2020

https://droughtmonitor.unl.edu/CurrentMap.aspx

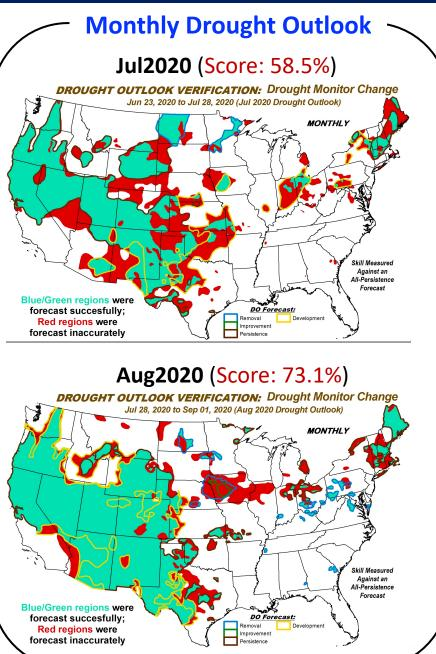
Drought Prediction and Predictability: CPC Seasonal Drought Outlook (SDO)



The limited forecast skill in AZ and NM:

- Inherently limited predictability of North American monsoon rainfall variability at seasonal lead time?
- Forecast tools?
 - Example: dynamical forecast models

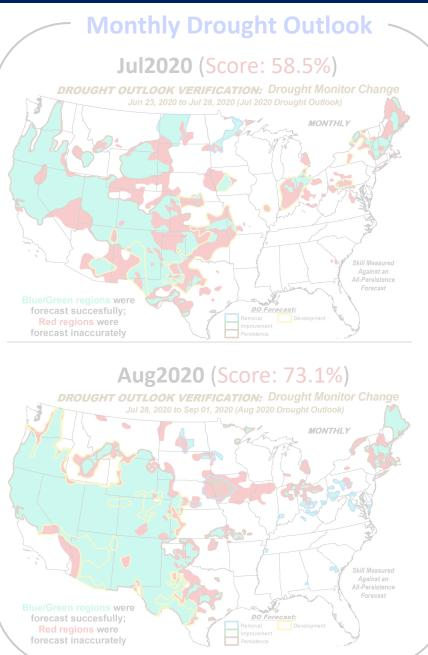
Drought Prediction and Predictability: CPC Drought Outlooks



Users may consider:

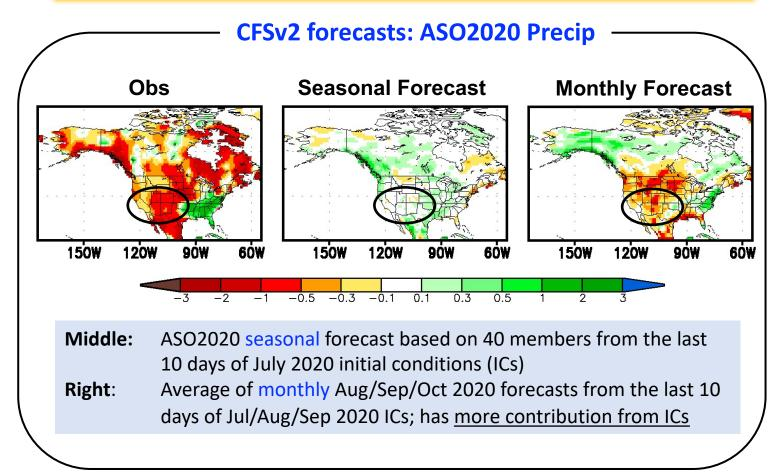
DOs at shorter lead time, where Monthly Drought Outlooks (MDOs) have generally higher forecast skills

Drought Prediction and Predictability: CPC Drought Outlooks

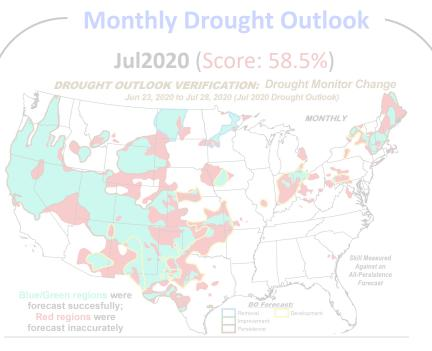


Users may consider:

DOs at shorter lead time, where Monthly Drought Outlooks (MDOs) have generally higher forecast skills



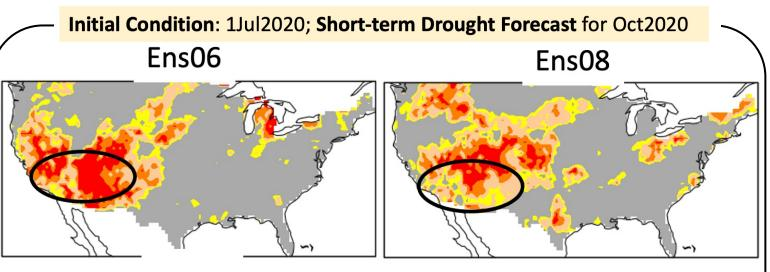
Drought Prediction and Predictability: CPC Drought Outlooks



<complex-block>

Users may consider:

- DOs at shorter lead time, where Monthly Drought Outlooks (MDOs) have generally higher forecast skills
- probabilistic drought outlooks, which are under development at CPC
 - The probability of capturing observed drought development in AZ and NM is low but not zero



Average of SPI3, SMP and SRI3 in percentiles
 NMME GFDL SPEAR: 2 out of the 15 members capture the 10bs.

Summary

- The 2020-21 Southwest U.S. drought is unprecedented in the USDM record
 - The rapid drought development during Jul-Oct 2020 helped shape the drought

Causes

- JAS2020: lack of North American monsoon rainfall
 - Record driest and warmest conditions in the southwest U.S.
 - The considerably weakened southerlies in the monsoon region are maintained by heating anomalies in the monsoon and nearby regions and transients in the northeastern Pacific
- Subsequent months: drought persisted due to below-average P and above-average T
- Prediction
 - The prediction of drought development is a main challenge
 - The limited forecast skill for drought development results from the challenge in predicting the JAS2020 precipitation deficits, which are likely due to the inherently limited predictability of North American monsoon rainfall at seasonal lead time
 - The forecast challenge can be in part remedied by considering
 - DOs at shorter lead time (e.g., monthly DOs)
 - probabilistic DOs (under development at CPC)

Summary

- The 2020-21 Southwest U.S. drought is unprecedented in the USDM record
 - The rapid drought development during Jul-Oct 2020 helped shape the drought
- Causes
 - JAS2020: lack of North American monsoon rainfall
 - Record driest and warmest conditions in the southwest U.S.
 - The considerably weakened southerlies in the monsoon region are maintained by heating anomalies in the monsoon and nearby regions and transients in the northeastern Pacific
 - *Subsequent months*: drought persisted due to below-average P and above-average T

Prediction

- The prediction of drought development is a main challenge
- The limited forecast skill for drought development results from the challenge in predicting the JAS2020 precipitation deficits, which are likely due to the inherently limited predictability of North American monsoon rainfall at seasonal lead time
- The forecast challenge can be in part remedied by considering
 - DOs at shorter lead time (e.g., monthly DOs)
 - probabilistic DOs (under development at CPC)