

## The Transition of Global Ensemble Forecast System to Fully Coupled Earth System Model for Subseasonal Predictions

#### Yuejian Zhu

Dingchen Hou, Bing Fu, Wei Li, Walter Kolczynski,

Hong Guan, Eric Sinsky, Bo Yang, Xianwu Xue, Yan Luo and Jiayi Peng

**Environmental Modeling Center** 

NCEP/NWS/NOAA

October 20-22 2020

Poster Presentation for 45th CDPW



# JFS Abstract

- The Unified Forecast System (UFS)-based Global Ensemble Forecast System version 12 (GEFS v12) will be implemented in NCEP operations in September 2020. This upgraded GEFS has demonstrated great improvement of the probabilistic forecast guidance for weather, medium-range, and sub-seasonal predictions based on 31 years of reforecasts and 3 years of retrospective forecasts. The GEFS v12 will run 31 members at 25-km horizontal resolution compared to the current 21 members at 33-km horizontal resolution, and additionally extends one cycle per day into the sub-seasonal range (35 days), beyond the standard 16-day forecast. The GEFS v12 system has also added a wave component to all members, as well as adding a special atmospheric aerosol member with this upgrade.
- This talk will mainly focus on forecast uncertainties of sub-seasonal predictions and plans for the transition from uncoupled GEFS v12 to fully coupled GEFS v13. The presentation will cover the following three aspects: 1) The success and highlights of GEFS v12 for weather and sub-seasonal predictions through various evaluation metrics; 2) The discussion of challenges associated with the un-coupled ensemble system, especially for sub-seasonal predictions; 3) Expectations from a fully-coupled global ensemble forecast system toward next operational implementation.





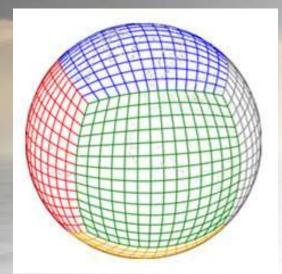
### **GEFS** Configurations

Components	V11	V12	V13 (future)
GFS Model	Semi-Lagrangian, 2015 version	FV3 (Finite-Vol Cubed-Sphere) GFSv15.1 version	FV3 (GFSv17)
Physics	GFSv13 package (Zhao-Carr MP)	GFSv15.1 package (GFDL MP)	Advanced Physics
Initial perturbations	EnKF f06	EnKF f06	EnKF anl
Model uncertainty	STTP (Stoch. Total Tend. Pert)	5-scale SPPT and SKEB	SPPT, SKEB and others
Boundary forcing	SST - Climatology relaxation	NSST + 2-tiered SST	Full coupling (MOM6, CICE6)
Tropical storm	Relocation for all members	No relocation	N/A
Horizontal Resolution	T <sub>L</sub> 574 (34km)/T <sub>L</sub> 382 (55km)	C384 (25km)	C384/0.25d (MOM6/CICE6/Wave)
Vertical resolution	L64 (hybrid)	L64 (hybrid)	L127 (hybrid)
Daily frequency	00, 06, 12 and 18UTC	00, 06, 12 and 18UTC	00, 06, 12 and 18UTC
Forecast length	16 days	16 days, <b>35 days (00UTC) - Support SubX</b>	16 days, 35 days (00UTC)
Members	Control + 20 pert members	Control + 30 pert members + 1 aerosol member	EnKF anl
Output resolution	0.5° x 0.5°	<b>0.25° x 0.25°</b> and 0.5° x 0.5°	0.25° (selected) and 0.5°
Output frequency	3hly for the first 8 days; 6hly for the rest	3hly for the first <b>10</b> days; 6hly for the rest	3hly for the first 16 days; 6hly for the rest
Reforecast	EMC offline – 20 years	30 years (1989-2018)	Yes
Implementation	December 2, 2015	September 23, 2020	2024



# **UFS GEFSv12: Transition from Spectral to FV3 Dycore**

#### The Finite Volume Cubed Sphere (FV3) dynamic core

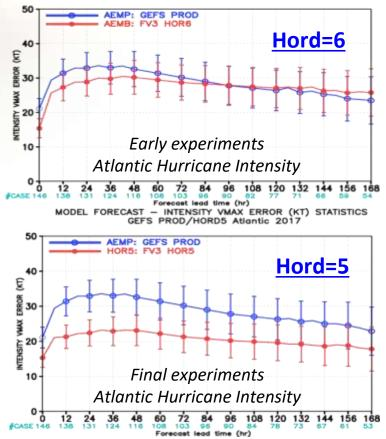


C384L64 ~ 25km resolution Non-hydrostatic

#### Key parameters

- Time step=450s; but use 300s for aerosol integration
- ksplit=2; for vertical mapping
- nsplit=6; for acoustic wave
- <u>hord=5;</u> horizontal advection scheme; see impact for TS intensity (right plot)
- nord=2; divergence damping 6 order diffusion; impact SKEB scheme
- d4\_bg=0.12; is coefficient for background higher-order divergence damping.
- Vtdm4=0.02; is coefficient for damping other-variables like vorticity, non-hydrostatic vertical velocity.
- Others similar to GFSv15.2

MODEL FORECAST - INTENSITY VMAX ERROR (KT) STATISTICS GEFS PROD/Benchmark Atlantic 2017



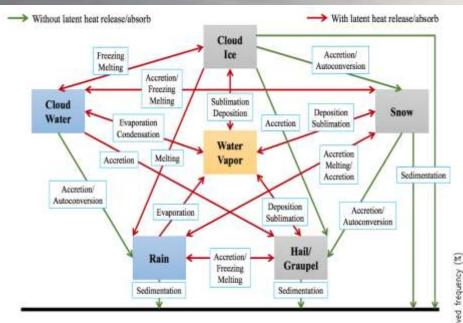




## **GEFSv12** Physics Changes

#### **Replace Zhao-Carr MP with GFDL MP**

Five prognostics cloud species: Liquid, ice, snow, graupel, rain more sophisticated cloud processes

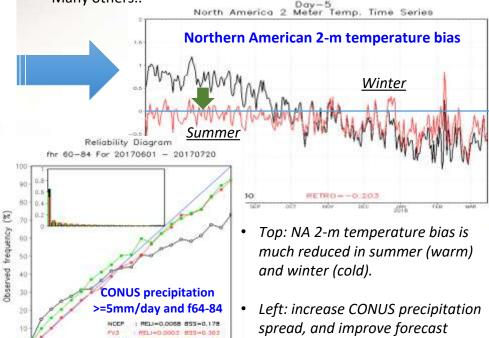


Processes and interactions of GFDL MP scheme

#### **Tuning parameters and coefficients:**

- Increase the conversion rate of ice cloud water to snow (psauto from 4.e-4 4.e-4 to *psauto=8.e-4 8.e-4*)
- Test 5 different sets of geographic gravity wave drag and mountain block coefficients, finally to use cdmbgwd=1.2;1.0
- Many others..

Forecast probability (% >5.00mm)



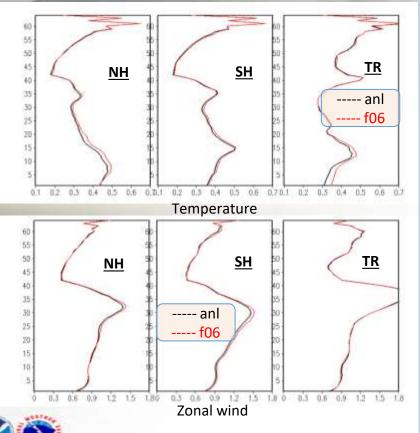
reliability



## **IC Uncertainty from EnKF 6-hr forecasts, No TSR**

•

#### **Example of FV3-EnKF spread vertical profile**



#### EnKF –

- Ensemble Kalman Filter is providing background error covariance to data assimilation and initial uncertainty (or perturbations)
- Spread of 80 ensemble members has demonstrated its growth in 6 hours

#### Why f06 ? –

- Current EnKF is running in final hybrid DA (GDAS), it is late for GEFS initialization
- ♦ There is less difference of anl and f06 in the structure (left)

#### Re-center –

- ♦ GEFS takes 1-30; 21-50; 41-70; 61-10 GDAS ensemble members for 00; 06; 12; 18 UTC respectively
- Ensemble re-centering applied for selected 30 perturbations.

#### Remove TC relocation –

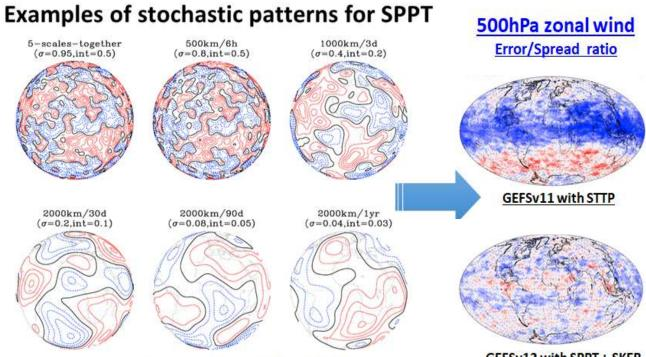
- Tropical storm relocation was introduced in 2006 for lower horizontal model/analysis resolution (~55km), but ~13km today, it is no longer necessary (similar to GFSv15.1)
- ♦ Less impact when we take out TSR process for GEFS.

## Model uncertainty in GEFSv12: SPPT and SKEB

- **SKEB**: Estimate energy lost each time step and inject this energy in the resolved scales, a.k.a stochastic energy backscatter (SKEB; Berner et al. 2009)
- SPPT and SHUM: perturb the results from the physical

parameterizations, and boundary layer humidity (Palmer et al. 2009), and inspired by Tompkins and Berner 2008, we call it SPPT and SHUM

#### • **Replace STTP for GEFSv12** with SPPT and modified SKEB (amplitude reduced to 0.5 from 1.0), no SHUM

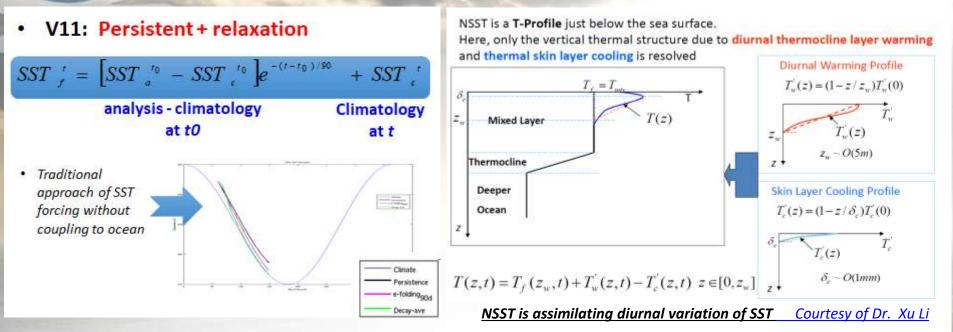


5-scale random patterns used in Stochastic Perturbed Physics Tendencies (SPPT). On the top of each plot, the numbers (except for upper left) represent the scales of spatial and temporal perturbations with the maximum amplitude and contour intervals in the parenthesis.

#### **GEFSv12 with SPPT + SKEB**

- No radiative perturbation for clear sky
- No perturbation under divided streamline

## **Ocean Forcing: NSST and 2-tiered SST**



V12: NSST+ Twotiered SST

$$SST'_{f} = (1 - w) * \left[ SST'^{t_0}_{a} - SST'^{t_0}_{cfsrc} + SST'_{cfsrc} \right] + w * \left[ SST'_{cfs} - (SST'_{cfs_c} - SST'_{cfsrc}) \right]$$

**Bias-corrected CFSv2** 

forecasts

#### Analysis + Climatological tendency

 $w(t) = \frac{(t-t_0)}{t-t_0}$  Two-tiered SST technique has been used for SubX project to provide real-time 35 days GEFS forecast to support CPC's subseasonal quidance. It has been demonstrated the value to improve tropical forecasts

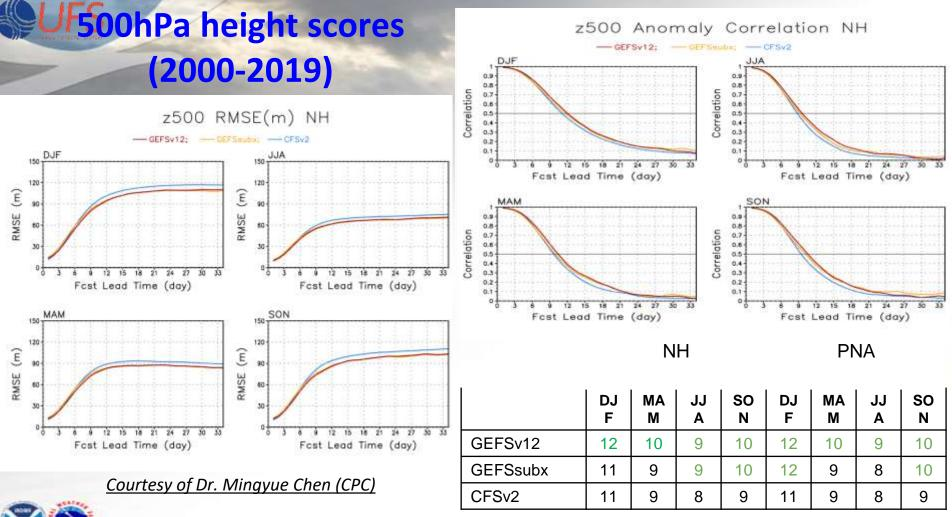


# **Evaluation of GEFSv12** Week-2, Weeks 3&4 Forecasts

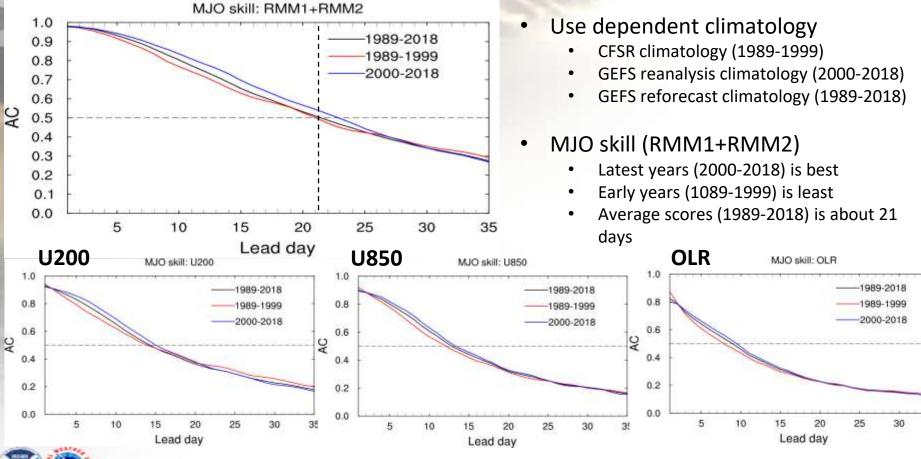
**Based 31 years reforecast** 

**Contributors: CPC and EMC** 





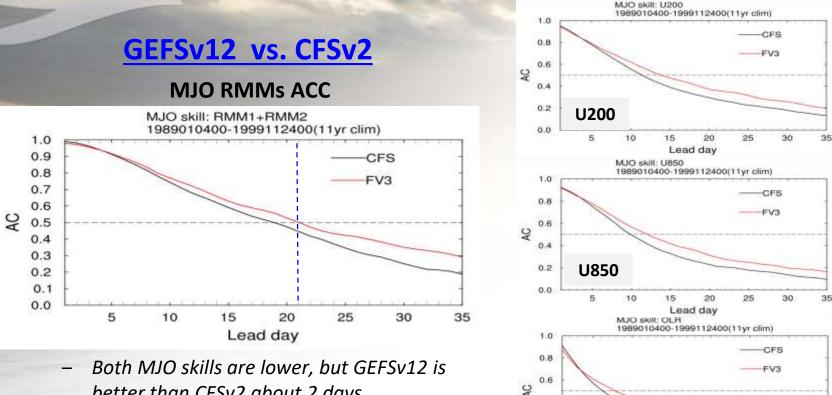
## **MJO RMM Skill during Different Periods**



Courtesy of Dr. Wei Li (EMC)

35

# MJO skills comparison (1989-1999)



0.4

0.2

0.0

Courtesy of Dr. Wei Li (EMC)

OLR

10

15

20

Lead day

25

30

35

- better than CFSv2 about 2 days
- The same for MJO components skill, GEFSv12 is better than CFSv2

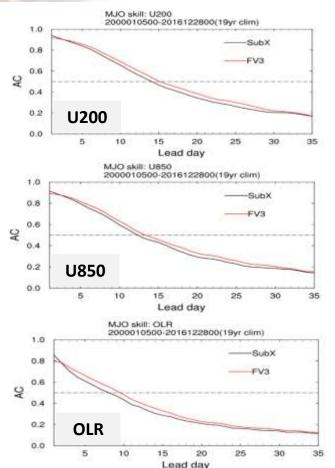
# **WUFS MJO skills comparison (2000-2016)**

#### **GEFSv12 vs. SubX MJO RMMs ACC** MJO skill: RMM1+RMM2 2000010500-2016122800(19yr clim) 1.0 0.9 SubX 0.8 FV3 0.7 0.6 4C 0.5 0.4 0.3 0.2 0.1 0.0 10 15 20 25 30 35 5 Lead day

- For MJO RMM skill (bias corrected), GEFSv12 (23+ days) > SubX GEFS for ~ 2 days
- For MJO components skill, GEFSv12 > SubX GEFS

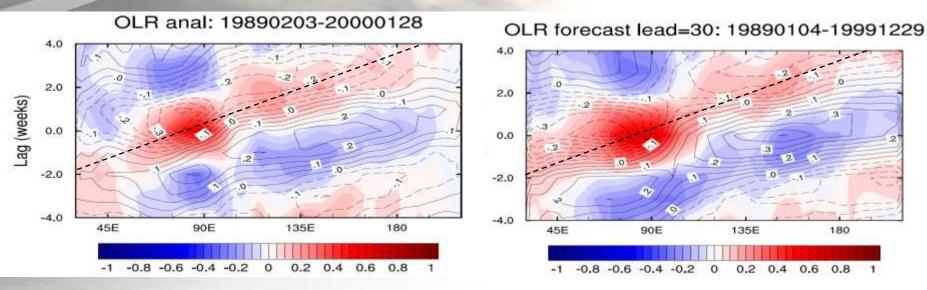


Courtesy of Dr. Wei Li (EMC)



# **MJO Components**

## Propagation of MJO in GEFSv12 1989 - 1999

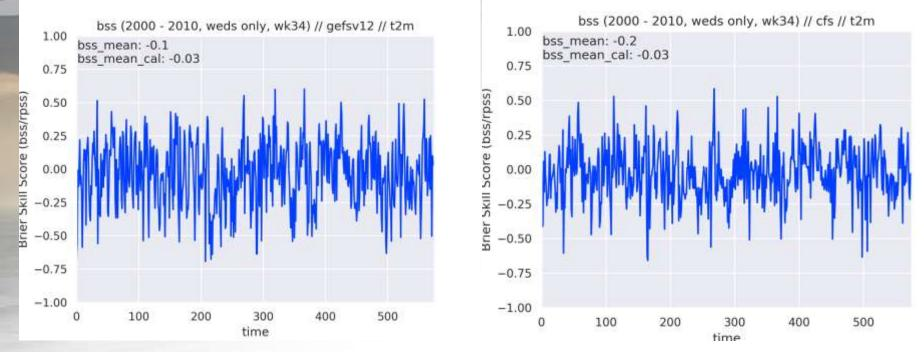


Spatial and time correlation (anomaly) in the **Central Indian Ocean** /time-lag of 11 years analysis (CFSR; left) and 30-day forecast (GEFSv12 ensemble mean; right). The correlation coefficient of OLR is in shaded and 850 zonal wind is in contours. The statistics indicate that there is a very good eastward propagation of signal (or MJO) from India Ocean. However, it is challenging to capture northward propagation of Intra-Seasonal Oscillations.



Courtesy of Dr. Wei Li (EMC)

## FS T2m: GEFSv12 vs CFS for 2000-2010



#### Summary:

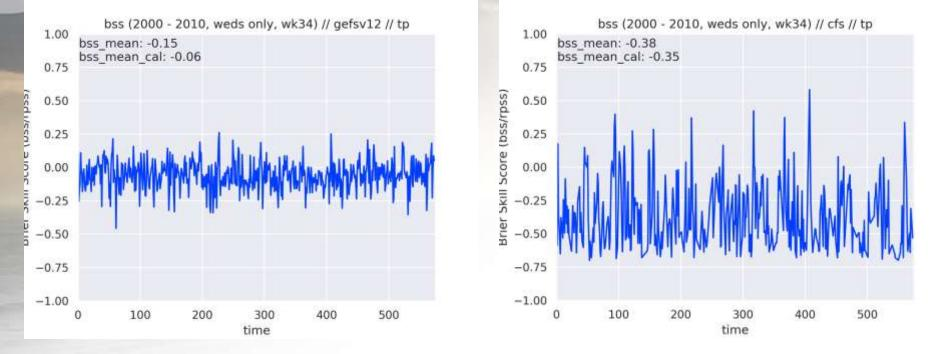
• The GEFSv12 is slightly better uncalibrated, and identical when calibrated.



Courtesy of Dr. Kyle MacRitchie



## Precip: GEFSv12 vs CFS for 2000-2010



#### Summary:

• The GEFSv12 has higher BSS than the CFS and less variance.



Courtesy of Dr. Kyle MacRitchie

# **Benefits from GEFSv12 implementation** (9/23/2020)

- GEFSv12 is much improved from GEFSv11:
  - Higher 500-hPa AC and CRPS scores to extend skillful forecast more than 12 hours.
  - Increased ensemble spread to better present forecast uncertainty.
  - Improved TC tracks, spread, and location of QPF maxima
  - Better handling of deepening extratropical cyclones
  - Extend about 1 day PQPF skill and more reliable precipitation forecasts
  - Improved representation of weather events near topography
- GEFSv12 is improved from SubX (GEFSv11+) and CFS of subseasonal forecast
  - GEFSv12 has demonstrated an extension of MJO skill by 2-3 days compared to GEFS SubX version.



• GEFSv12 shows much better scores than GEFS SubX version and CFSv2 for 500hPa height PAC scores of NH and PNA.