# The 557th Weather Wing

## 14 WS Evolution of the State of the Climate Product





Ray Kiess, *Justyn Jackson*, Andy Lahr, Patrick Johnston, Bob Falvey, Ryan Hunt, Bill Frey

INFORMATIONAL 21 October 2020



# **Motivation**



## Original State of the Climate

- 20 Page Narrative with some supporting graphics
- Issued monthly
- Described Temp, Precip, Drought
- Discussed climate oscillations
- No discussion of impacts
- Not predictive
- Hosted on the website
- Small user base
- Does it inform decisions?

Is it worth it?

Yes!

## Reimagined

- Instead of a narrative, how about a slide presentation?
- Can we issue weekly?
- Maps tell the story!
- Which climate oscillations?
- So what?
- Convey predictions?
- Interactive telcon presentation?
- Larger user base
- Why is this important?

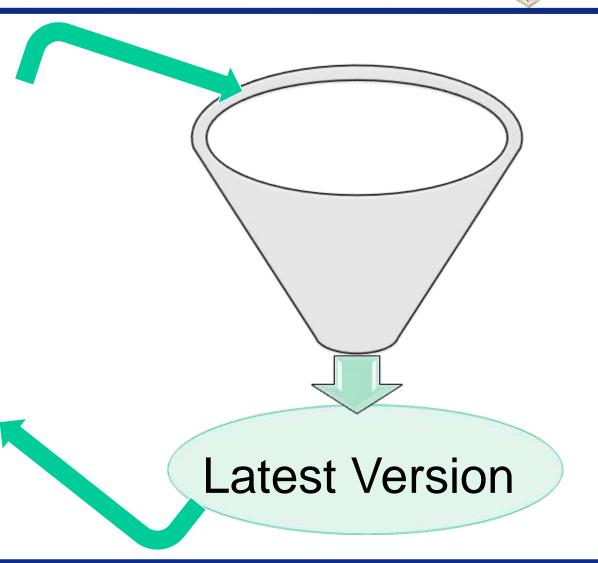
Let's transform it!



# **Evolution Path**



- How do others convey climate information?
  - AMS, CDPW, CPC Stakeholder
- Hold internal presentations
  - Gain confidence, assess gaps
- Invite stakeholders
  - Incorporate feedback
- Go live!
  - Incorporate feedback
- Add new capabilities
  - **Ex. Hazard charts**





# State of the Climate Brief Examples: Teleconnections, Analysis, & Impacts

Verification



## **Climate Drivers**

Precipitation Verification - CFS Week 3 Prediction from 25 Aug 2020


**AFRICOM** 

Climate Information → Intelligence



Main Teleconnections Impacting

Recent Climate Patterns





We highlight climate modes of variability that have recently influenced regional precipitation and temperature patterns. We explain a teleconnection's typical impacts and forecast how the relevant climate index will evolve in the future. This helps our users understand what may be driving climate patterns in their area of interest.

 An increasing emphasis is being placed on precipitation and temperature verification. Week 3 CFSv2 predictions are verified using CFSR data. We are postured to soon begin computing more rigorous quantitative verification statistics.

We relate how climate drives hazardous impacts in regional areas. These slides describe what happened, why is it important, and our prediction and confidence level whether the impact will improve, worsen, or persist over the forecast period.

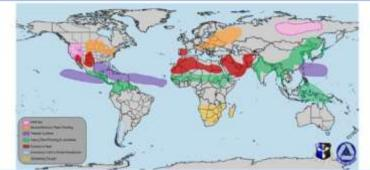


# State of the Climate Brief Examples: Global Hazards



## **Global Hazards Assessment**

# Global Hazards: 21 Aug – 28 Aug

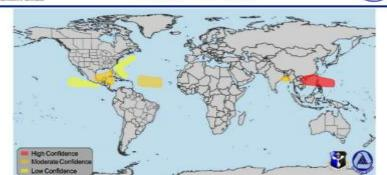


A global hazards assessment identifies potential hazards in week 3, including wildfires, severe thunderstorms, heavy rain and flooding, excessive heat, anomalous cold and winter precipitation, and worsening drought.

### **Collaboration Effort**



Tropical Cyclone Hazards 2 Oct – 9 Oct



A weekly collaboration with the Joint Typhoon Warning Center has recently led to the development of a week 3 global tropical cyclone hazards outlook.

## **Regional Decision Aid**



Global Hazards Outlook 21 Aug – 28 Aug 2020



	AFRICOM	CENTCOM	EUCOM	INDOPACOM	NORTHCOM	SOUTHOOM
Main Hazards	Picory Ham, Flooding, Drought, and Excessive Heat	Excessive Heat	Excessive Heat Devere I hunderstorms & Dash Daviding	Tropical Cyclones, Heavy Rain and Floodings and sides	Severe Handersterns, Wildfars, Excesses feal, and Proposi Oycones	Peary Ran, Flooding, Landvidge, and SozwiCold
Most Likely Locations	Heavy Rain/Flooding Substance Country In the Equator  Eccessive Heat Subses Desert  Orought Southers / Wisse	Lower chroshess of the Araban Personal Levant For the wooden Authorities, and Passion	Thunderstorms and Plask Fleeding Comes and eastern Except, exacting western Human Exceptive Heat Spain and Portugal	Tropical Cyclones: Worthin Partial Planding Landsides: Print bandshoot, Report Shutan, Doubless Nos. english Chris. Noran Persissal, northern Spon, and Indonésia.	Severa Storms Michael Plants, Upon Michael Mi	Heavy Raim, Flooding, & Landaldes Centra America Calanhia, Veneziana, Oujana, Sarrasine, A heiselt Trapical Optiones Calanhia Centra America Sancia Sancia Andreita Sancia Andreita Magnetina (C. Assessina Angentina)
onfidence	150		Moderate (All Hasseria)	ne frankliken	Moderate - Severe Storms Tropical Cyclones	Moderate Trapical Cyclones, Sown & Cold

A tabular overview of the hazards outlook graphics summarizes the hazards for each area of interest, identifies specific regions that may be impacted, and communicates our level of confidence in the predicted hazards that may impact these regions.



# State of the Climate Brief



- The State of the Climate brief is hosted every Friday 80 email invites and growing
- Climate analysis and discussion
  - Dominant modes of climate variability
  - 7- and 30-day analysis of temperature and precipitation
  - Week 3 prediction and verification
  - Global hazards assessments
  - Regional climate impacts
- The last Friday of every month is a monthly version of the State of the Climate that analyzes the last 30 days of regional temperature and precipitation patterns, provides a regional climatology for the upcoming month, and shows a 1-month prediction for the upcoming month.